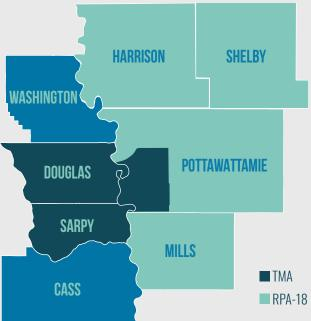
# **EXECUTIVE SUMMARY MATRIX: MEETINGS**

COMMITTEES	MEETING TIMES	STANDARD ENGAGEMENT				GEOGRAPHIC BOUNDARIES
Council of Officials  MAPA's governing body, representing each of the governmental units in the MAPA six-county region. Approves the agency's long range plan and sets overall policy.	Four times a year (March, June, October, December) at various times and locations	<ul> <li>Subject to open meeting act</li> <li>Public notice published 4-20 days before meeting date</li> <li>Meeting date published on MAPA website, MAPA calendars and MAPA Newsletter</li> </ul>			MAPA Service Area	
<b>Board of Directors</b> Comprised of elected officials. Meets monthly to carry out policies set by the Council of Officials and oversee agency activities.	The fourth Thursday of every month (except November) at 1:30 pm at MAPA	Agenda and materials sent to members website and at MAPA offices, Minutes p     Social media posts     Final Agenda posted at least 48 hours b	oosted on the Ma before start of m	APA website neeting at MAPA off	ices and website	
Finance Committee A committee of the Board of Directors. Monitors the financial status and operation of the agency, including reviewing expenditures and recommending the annual budget.	The third Wednesday of every month (except November) at 8:30 am at MAPA	Emergency Agenda posted less than 48 hours prior to the start time of the meeting at the MAPA office and on the MAPA website; only items deemed as emergency by the MAPA Executive Director (or Committee Chairperson for TAP-C & ProSeCom)will be allowed			he MAPA website; only items deemed as emergency by the MAPA Executive Direc-	
MAPA Foundation Board A 501(C)(3) corporation serving as the regional Non-Profit Development Organization (NDO) for Cass, Douglas, Sarpy, and Washington Counties. The MAPA Board serves as the MAPA Foundation Board.	Meets as-needed prior to the monthly Board of Directors meetings.				Cass, Douglas, Sarpy, and Washington Counties	
<b>Transportation Technical Advisory Committee (TTAC)</b> Advises and provides technical guidance to the Board of Directors about transportation matters. Comprised of city and county engineers, planners, and public works representatives, as well as engineers from the State of Nebraska and the State of lowa.	Monthly (except November), on the Friday before each MAPA Board meeting at 10 am at MAPA					МАРА ТМА
Regional Planning Advisory Committee (RPAC) Advises and provides technical guidance to the Board of Directors about regional planning. Guides the work of the Heartland 2050 Implementation Committees. Includes city and county representatives, implementation committee chairs, representatives from public utilities and the Chamber of Commerce and at-large members.	The first Friday of every other month (Feb, Apr, June, Aug, Oct, Dec) at 10 am at MAPA					MAPA Service Area
Coordinated Transit Committee (CTC) A sub-committee of TTAC. Provides oversight and guidance for the Coordinated Transit Plan and project selection for Section 5310 funding. Composed of various health and human service agencies, private and not-for-profit providers, city officials, Metro Transit, and concerned citizens.	Quarterly (Jan, April, July, October) on the third Wednes- day at 10:30 am with additional meetings as necessary				MAPA TMA	
<b>Transportation Alternatives Program Committee (TAP-C)</b> A sub-committee of TTAC. Includes planners, engineers, advocates, and staff from local and state jurisdictions. Meets regularly to discuss the process for making awards and reviewing project applications.	Meetings called as needed (2-4 times/year)					
Project Selection Committee (ProSeCom)  A sub-committee of TTAC. Meets periodically to develop project selection criteria and review project applications for regional Surface Transportation Program (STP) funding.						
Heartland Mini-Grant Selection Committees  Meets as needed to review and recomend project applications for the Heartland 2050 Mini-Grant program. Includes members from TTAC and RPAC.		None				MAPA TMA
Heartland 2050 Implementation Committees Stakeholder committees working in four areas: Equity & Engagement, Housing & Development, Infrastructure and Natural Resources. Committees are open to the public and work to move the Heartland 2050 vision forward. Overseen by RPAC.	Each committee meets on its own schedule	Meeting dates published on Heartland 2050 website.	No public notice published	No agendas published	No agendas published	MAPA Service Area
Rural Planning Affiliation 18 (RPA-18) Policy Board Guides and sets policy of the RPA-18 local transportation planning affiliation on matters necessary to comply with state and federal legislation. Allocates federal funds to eligible projects within its service area.	Second Wednesday of every month at 11 am at MAPA (Policy Board and Technical Committee meetings are held concurrently)	Public notice     Meeting date published on MAPA website, MAPA calendars and MAPA Newsletter	Public notice published 4-20 days before	Posted at least 48 hours before start of meeting at MAPA offices	Posted less than 48 hours prior to the start time of the meeting (MAPA	RPA-18
Rural Planning Affiliation 18 (RPA-18) Technical Committee Responsible to the RPA-18 Policy Board for the initiation, review and recommendations of transportation related activities.		Agenda and materials sent to     members 7 days before meeting     Agenda posted on the MAPA website and at MAPA offices     Minutes posted on the MAPA website	meeting date	and website	office and website); only items deemed as emergency by the MAPA Executive Director will be	RPA-18
		Social media posts			allowed	







# **Metropolitan Area Planning Agency**

2222 Cuming Street Omaha, NE 68102-4328

™ mapa@mapacog.org

in linkedin.com/company/metropolitan-area-planning-agency

twitter.com/mapacog



facebook.com/MAPA2222



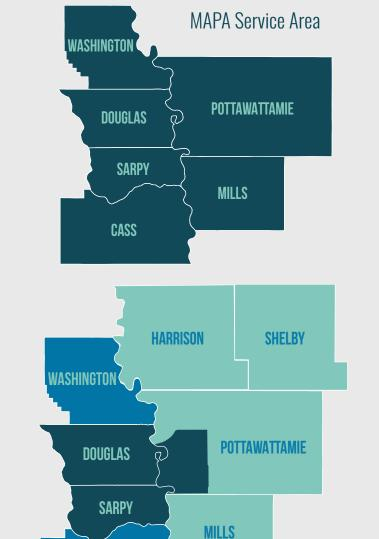
instagram.com/mapa\_cog



# **EXECUTIVE SUMMARY MATRIX:** WORK PRODUCTS

COMMITTEES	STANDARD ENGAGEMENT	FREQUENCY	PUBLIC COMMENT PERIOD	GEOGRAPHIC BOUNDARIES		NEXT COMPLETED
<b>Long Range Transportation Plan (LRTP)</b> A 25-year plan which provides a list of transportation projects to meet the future transportation needs in the Omaha-Council Bluffs metro area. In order to be eligible for federal funding, projects must be listed in the LRTP.	Presented to MAPA Board, public comment period, Post- ed on MAPA website; Social media, MAPA Newsletter	5 years	Draft - 30 days, Major Amendment: 30 days, Minor Amendment: 7 days	МАРА ТМА	October 2020	FY 2026
Transportation Improvment Program (TIP) List of transportation projects that are planned to be constructed in the upcoming six years. Includes all types of transportation projects that are funded federally through the United States Department of Transportation (USDOT). This document is updated annually.	MAPA Board, TTAC & RPAC Meetings can serve as the public meetings.	Annual	Project Selection: 30 days, Draft - 30 days, Amendment: 7 days, Emergency Amendment: 24 hours	МАРА ТМА	June 2022	June 2023
Unified Planning Work Program (UPWP) Provides a strategic view and direction for MAPA's transportation planning activities. Documents MAPA's proposed transportation-related activities and projects for the upcoming fiscal year (July 1 – June 30).		Annual	Draft: 30 days, Amendment: 7 days	MAPA TMA	May 2023	May 2024
Community Development Work Program (CDWP)  Provides a strategic view and direction for MAPA's community and economic development activities. Documents MAPA's proposed community and economic development activities and projects for the upcoming fiscal year (July 1 – June 30).		Annual	Draft: 30 days	MAPA Service Area	May 2023	May 2024
Coordinated Transit Plan (CTP) Identifies the transportation needs of individuals with disabilities, older adults, and people with low incomes, provides strategies for meeting these needs, and prioritizes transportation services for funding and implementation. In order to be eligible for federal Enhanced Mobility for Individuals and Individuals with Disabilities (Section 5310) Program funding, projects must be included in the CTP.		5 years	Draft: 30 days, Amendment: 7 days	МАРА ТМА	October 2022	FY 2028
Public Participation Plan (PPP) Outlines how MAPA will work to achieve public participation for regional planning and programming efforts.		5 years	Draft: 45 days, Amendment: 45 days	MAPA Service Area	June 2019	August 2023
Civil Rights Plan (Title VI) Outlines how laws and federal regulations, specifically those prohibiting discrimination, are implemented in MAPA's processes. Includes MAPA's Title VI Policy as well as the complaint process for both Title VI and ADA.		3 years	Draft: 30 days	MAPA Service Area	FY 2021	FY 2024
Comprehensive Economic Development Strategy (CEDS)  An economic roadmap to diversify and strengthen the regional economy through the collaboration of public and private sectors. Includes local goals and strategies and identifies priority programs and projects for implementation.		5 years	Draft: 30 days	MAPA Service Area	FY 2020	FY 2025
Performance Management  Monitoring of local performance measures as specified in the Moving Ahead for Progress in the 21st Century Act (MAP-21) to address challenges facing the transportation system. These challenges include improving safety, maintaining infrastructure condition, reducing traffic congestion, improving efficiency of the system and freight movement, protecting the environment, and reducing delays in project delivery.		Annual	Draft: 30 days	МАРА ТМА	FY 2023	FY 2024
Congestion Management Process		Annual	Draft: 30 days	MAPA TMA	TBD	TBD
Equity Assessment Annual assessment that scores MAPA's work in each of the eight areas included in MAPA's 2020 Equity Resolution.	Presented to MAPA Board, Posted on MAPA website; Social media, MAPA news- letter - no public comment period	Annual	None; presented to the MAPA Board at the end of each fiscal year	MAPA Service Area	July 2022	July 2023
RPA-18 Long Range Transportation Plan (RPA LRTP)  Outlines the existing status and future needs of the RPA-18 area's transportation system. Helps set the direction of planning efforts and programming investments and guide the priorities and projects that will be submitted for federal funding.	Presented to the RPA Technical and Planning Committees, public comment period, Posted on MAPA	5 years	Draft - 30 days, Major Amendment: 30 days, Minor Amendment: 7 days	RPA-18	FY 2014	FY 2025
RPA-18 Transportation Improvement Program (RTIP)  Describes improvements programmed for RPA-18 over the next four years as a result of the transportation planning process	website; Social media, MAPA Newsletter	Annual	Draft - 30 days, Project Selection: 30 days, Amendment: 7 days, Emergency Amendment: 24 hours	RPA-18	FY 2024	FY 2025
RPA-18 Passenger Transportation Plan (RPA PTP)  Five year planning document to coordinate health and human services, transportation, and public transit agencies to promote and further the development of the region's public transportation systems. The current version of this document covers both the RPA-18 and RPA-13 areas in Southwest Iowa.		5 years	Draft: 30 days, Amendment: 7 days	RPA-18	FY 2024	2027
<b>RPA-18 Transportation Planning Work Program (RPA TPWP)</b> Policy document guiding transportation investments for the region. Identifies transportation planning tasks and serves as the basis for funding for the upcoming fiscal year (July 1 - June 30).		Annual	Draft: 30 days, Amendment: 7 days	RPA-18	FY 2024	FY 2025





# **Metropolitan Area Planning Agency**

2222 Cuming Street Omaha, NE 68102-4328

CASS

™ mapa@mapacog.org

■ TMA

■ RPA-18

in linkedin.com/company/metropolitan-area-planning-agency

twitter.com/mapacog

facebook.com/MAPA2222

instagram.com/mapa\_cog



#### 2024 PUBLIC PARTICIPATION PLAN

# **TABLE OF CONTENTS**

MAPA Roles & Jurisdictions	3
Council of Governments	3
Transportation Planning Affiliations	4
Economic Development District	4
Public Participation Plan Overview	4
2024 Public Participation Plan Update	5
Requirements for MAPA's Public Participation Process	5 7
Development of the Public Participation Plan	
Methods of Engagement	8
Meetings	8
Public Engagement Tools	9
Incorporating Public Comments into MAPA Plans and Projects	10
Public Participation for MAPA Committees	10
MAPA Committees	11
MAPA Sub-Committees & Working Groups	11
Regional Planning Affiliation (RPA) 18	11
Public Involvement in Major Planning Activities	12
Long Range Transportation Plan (LRTP)	13
Transportation Improvement Program (TIP)	14
Unified Planning Work Program (UPWP)	15
Coordinated Transit Plan (CTP)	16
Public Participation Plan (PPP)	17
Evaluation	18
Evaluation Methods and Performance Goals	19
Appendix A: Public Meeting Checklist	
Appendix B: Glossary	
Appendix C: Environmental Justice (EJ) & Limited English Proficiency (LEP)	
Outreach Organizations	
Appendix D: Resource Agencies and Interested Parties	
Appendix E: ADA Compliance Facility Checklist	
Appendix F: Legal Public Participation Requirements	

Dates of Approval

TTAC:

MAPA Board of Directors:

RPA-18 Policy & Technical Committee:

For all MAPA and RPA-18 hosted meetings the following will apply:

If there are inquiries about

- Public facility Access

- Language, hearing and or sight accommodations (Spanish, American

Sign Language, Braille Signage)

Call t: 402-444-6866 email: mapa@mapacog.org

- To view or file a Title VI or ADA complaint, please call or email MAPA office at 402-444-6866 and ask for the ADA or Title VI Coordinator: titlevi@mapacog.org

The preparation of this document was financed in part with funding from the United States Department of Transportation (USDOT), administered by the Nebraska Department of Transportation (NDOT) and lowa Department of Transportation (Iowa DOT). The opinions, findings and conclusions expressed in this publication are those of the authors and do not necessarily represent USDOT, NDOT or Iowa DOT.

### MAPA ROLFS & JURISDICTIONS

The Metropolitan Area Planning Agency (MAPA) was created by local governments in 1967 to serve as the regional planning agency for the greater Omaha-Council Bluffs region. MAPA performs planning and development work, especially to address problems that are regional in scope and cross jurisdictional boundaries.

MAPA serves in a variety of roles throughout the region; Figure 1 illustrates the different geographies served by each role.

#### **Council of Governments**

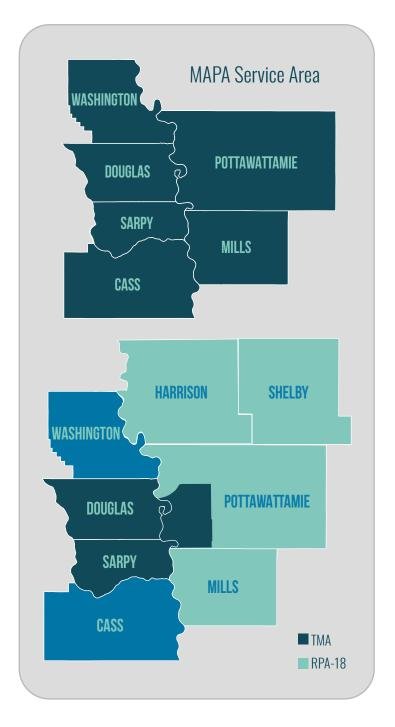
Determined by MAPA's Interlocal Agreement, the current Council of Governments service area includes Douglas, Sarpy, Cass and Washington Counties in Nebraska and Pottawattamie and Mills Counties in Iowa.

MAPA is governed by a Council of Officials (COO), made up of representatives from each of the governmental units (cities, counties, school districts, resource agencies, and other governmental bodies) within the six-county area. The Council's roles include approving the agency's long range plan and setting overall policy.

The MAPA Board of Directors (Board) serves as the Council of Officials' executive committee and is made up of elected officials representing specific jurisdictions of the Council of Officials. The Board carries out policies set by the Council of Officials and oversees agency activities.

The Transportation Technical Advisory Committee (TTAC) reviews and makes recommendations related to transportation to the MAPA Board.

The Regional Planning Advisory Committee (RPAC) advises and provides technical guidance to the MAPA Board about regional planning.



The relationship, responsibility, and composition of the Board of Directors, Council of Officials, TTAC and RPAC are described in the MAPA Interlocal Agreement and relevant Committee Bylaws.

# **Transportation Planning Affiliations**

In its role as a Metropolitan Planning Organization (MPO), MAPA is the pass-through agency for millions of dollars in federal transportation funding for the MAPA **Transportation Management Area** (**TMA**). The MAPA TMA consists of Douglas and Sarpy Counties in Nebraska and urbanized portions of western Pottawattamie County in Iowa.

In addition, MAPA serves as the administrator for the **lowa Regional Planning Affiliation 18 (RPA-18)**, which includes the counties of Harrison, Mills and Shelby, and the non-urbanized portion of Pottawattamie County.

### **Economic Development District**

The six-county MAPA region is recognized by the U.S. Economic Development Administration as an Economic Development District (EDD). As such, MAPA works to bring together partners from the public, private and nonprofit sectors to implement plans and strategies that aim to diversify the regional economy and strengthen areas where disinvestment has occurred. One function of the MAPA EDD is to establish a regional resiliency blueprint known as a Comprehensive Economic Development Strategy (CEDS).

# **Public Participation Plan Overview**

Planning for a large and diverse region requires substantial input and public participation. The voices of the people who live, work and play here have varying, and sometimes conflicting, needs and priorities; however, their voices must be heard if we are to develop planning policies that truly meet the needs of the region. MAPA is committed to conducting robust public outreach and engagement and has outlined that commitment in this **Public Participation Plan (PPP).** 

The purpose of the Public Participation Plan is to

provide baseline policy and standards to guide outreach and engagement activities for MAPA and RPA-18 public committee meetings and projects to ensure that the general public, relevant stakeholders, and state and federal agencies are included in MAPA's planning activities.

The Public Participation Plan is updated every five years and must be approved by the MAPA Board at least one year prior to the development of a new Long Range Transportation Plan (LRTP).

It is important that planning efforts are inclusive of all members of the community, especially those that are traditionally underserved by past and current transportation programs, facilities, or services. Public participation efforts may go above and beyond these baseline standards to meet unique project needs and to allow projects and programs to be flexible and adaptive, but must meet the minimum requirements found in the PPP.

# MAPA's Commitment to **Public Participation**

- Ensure early and continuous public notification about regional planning
- Provide meaningful information concerning regional planning
- Obtain participation and input to inform regional planning efforts
- Commit to listen to those affected and marginalized to learn how MAPA can help
- Include robust representation from communities of color

#### **Common Terms**

- **Member of the Public:** any person who lives, works or plays in the
- Stakeholder: Someone who can provide valuable input and feedback on MAPA's projects and programs. This can include representatives groups.
- **Public Meeting:** Most of MAPA's meetings are open to the public to attend. However, meetings of powers (COO, Board, TTAC, RPAC) are considered Public Meetings and must comply with the lowa and Nebraska Open Meetings Acts.

### 2024 Public Participation Plan Update

This update to the public participation plan includes a greater focus on creating a more equitable and just region and reflects lessons learned from the global COVID-19 pandemic.

#### **Regional Equity Resolution**

In June 2020 the MAPA Board of Directors passed an Equity Resolution to reaffirm MAPA's commitment to a more equitable and just region and outlined eight action items to guide MAPA's work in this area. The PPP presents a valuable opportunity to advance principles of participation that are inclusive of affected and marginalized groups and that address the needs of African-American and other historically disadvantaged populations in MAPA's regional planning and funding decisions.

#### Virtual Public Involvement (VPI)

The global COVID-19 pandemic provided an opportunity to integrate new and more inclusive forms of public participation. The widespread adoption of virtual meeting options created an opportunity to engage a larger sector of the public with increased access to meetings, forums and virtual workshops being broadcast online. These engagement efforts reached a wider audience and provided the public an opportunity to engage outside of traditional set times and meeting locations. The integration of virtual engagement is something that will carry forward within MAPA's engagement strategies.

## Requirements for MAPA's **Public Participation Process**

MAPA's work is subject to Federal and State requirements and implements the three C's of transportation planning—Continuing, Cooperative, and Comprehensive—meaning the public is involved in the planning process in an inclusive as possible manner and that MAPA emphasizes providing continuous and equitable opportunities for public involvement.

MAPA's many roles as COG, MPO, EDD, and RPA administrator result in the agency serving as a conduit for several sources of federal funding from the Federal Highway Administration (FHWA), the Federal Transit Administration (FTA), the Environmental Protection Agency (EPA), the U.S. Department of Housing and Urban Development (HUD) and other state and federal agencies. Due to the nature of the federal funding that MAPA receives, many different laws and federal regulations apply to MAPA's activities; MAPA strictly adheres to all Federal and State requirements relevant to our activities.

#### Civil Rights and Title VI

MAPA assures that no person shall, on the grounds of race, color, national origin, age, disability/handicap or sex, as provided by Title VI of the Civil Rights Act of 1964 and the Civil Rights Restoration Act of 1987 (P.L. 100.259), be excluded from participation in, be

denied the benefits of, or be otherwise subjected to discrimination under any program or activity receiving Federal financial assistance.

MAPA further assures every effort will be made to ensure nondiscrimination in all of its programs and activities, whether those programs and activities are federally funded or not. In the event that MAPA distributes Federal aid funds to another entity, MAPA will include Title VI language in all written agreements and will monitor for compliance. MAPA's Title VI Coordinator is responsible for initiating and monitoring Title VI activities, preparing reports and other responsibilities as required by 23 Code of Federal Regulations (CFR) 200 and 49 Code of Federal Regulation 21.

MAPA has developed a combined Civil Rights and Title VI Plan to outline these policies; the plan is available online and included in Appendix A.

#### **Environmental Justice**

Executive Order (E.O.) 12898, Federal Actions to Address Environmental Justice in Minority Populations and Low-Income Populations, was issued in 1994. Its purpose is to focus federal attention on the environmental and human health effects of federal actions on minority and low-income populations with the goal of achieving environmental protection for all communities.

MAPA strives to ensure that environmental justice is a consideration in all engagement efforts. This means ensuring full and fair participation of minority and low-income populations, including special considerations that must be made to ensure adequate representation and outreach to accommodate sensitive and historically disadvantaged populations. Planning efforts will consider the populations that may be affected as well as the potential benefits and impacts of a plan or program.

#### **Selected Federal and State Requirements**

Below is a listing of some of the Federal and State

Requirements that MAPA adheres to. For more details see Appendix B.

- Infrastructure Investment and Jobs Act (IIJA) / Bipartisan Infrastructure Law (BIL) of 2021 The current transportation authorizing legislation, which prioritizes early and continuous public engagement in the transportation planning process with a particular emphasis on outreach to underserved and underrepresented communities and digital equity.
- <u>Title VI of the Civil Rights Act of 1964 (Title VI)</u>
   Ensures that no person shall, on the grounds of race, color, sex, national origin, or physical handicap, be excluded from participation in transportation programs.
- The Americans with Disabilities Act of 1990
   (ADA) The disabled communities shall be involved in the development and improvement of transportation services. People with disabilities shall be able to access meeting sites and have access to the information.
- Age Discrimination Act of 1975 Prohibits discrimination on the basis of age in programs or activities receiving federal-aid funds.
- Clean Air Act of 1970 (CAA) The public are given the opportunity to participate in plans and activities, which impact their daily lives, including area quality issues.
- Executive Order 12898, Federal Actions to Address Environmental Justice (EJ) in Minority and Low-Income Populations Address the benefits and burdens of federally funded community investment of low income and minority populations.
- Executive Order 13166, Improving Access
   to Services for Persons with Limited English
   Proficiency (LEP) Requires public agencies
   to ensure public materials are available

in the native language of areas with a disproportionately high concentration of limited English proficiency population.

- Executive Order 13985, Advancing Racial Equity and Support for Underserved Communities **Through the Federal Government** Requires public agencies to perform equity assessments.
- Executive Order 14008, Executive Order on Tackling the Climate Crisis at Home and Abroad created the government-wide Justice40 initiative, establishing the goal that at least 40% of the benefits of certain federal investments flow to disadvantaged communities.

### **Development of the Public Participation Plan**

The 2024 Public Participation Plan (PPP) is an update to the 2019 Public Participation Plan. This Plan was developed through collaboration of MAPA transportation, communications and outreach, and community development staff. Figure 1.2 illustrates the overall process utilized to update this plan, leveraging input from the Transportation Technical Advisory Committee (TTAC), the Regional Planning Advisory Committee (RPAC), the Equity and Engagement Committee (EEC) and the MAPA Board of Directors.

During the 45-day public comment period for this Draft, MAPA will also solicit and provide additional opportunities for public and stakeholder input through postings on social media, the MAPA website, the MAPA newsletter, and in local newspapers.

#### **Resource Agency Survey**

As a part of the plan development process, a survey was sent to the resource agencies and interested parties asking how they would like to be involved in the planning process. The survey asked respondents to select which types of outreach they felt were the most effective and what areas MAPA should improve on. [This effort is currently in progress; will insert survey results here for the final document] See the list of resource agencies in Appendix D.

Figure 1.2: Public Participation Plan Approach



# **Methods of Engagement**

MAPA is committed to providing equitable access to efficiently and effectively reach out and engage the public in MAPA's decision making process. Programs and plans that have public outreach components can use the methods in the public participation plan as a guide in developing project-specific outreach opportunities that can be further refined and tailored to align with the specific scope and audience of the project.

### **Meetings**

There are many factors to consider when scheduling meetings, open houses, public forums, or committee meetings. Most of MAPA's meetings are open to the public to attend. However, meetings of committees with decision-making powers (COO, Board, TTAC and RPAC) are considered Public Meetings and must meet the requirements found in the lowa and Nebraska Open Meetings Acts.

For the purposes of establishing a minimum criteria for hosting a meeting the following are the base principles that MAPA staff will strive to achieve:

#### **Site Selection**

The following outline requirements and best practices for the selection of a site for a MAPA event.

#### Site Selection Requirements

- All locations will comply with the American with Disabilities Act of 1990. MAPA will use the ADA compliance checklist (Appendix XX) to evaluate potential meeting sites. If a member of the public wants to inquire about the accessibility of a public meeting, please call the MAPA front office at 402-444-6866.
- All locations will have proper emergency protocols. This includes clearly marked emergency exits, fire extinguishers, AED, and tornado shelters.

#### Site Selection Best Practices

- The meeting location allows the maximum number of the public to have an equal opportunity to attend
- The location is accessible by transit
- The location accommodates bicycle parking
- Prefer the use of public facilities such as community centers, city and county offices, libraries, and schools
- Meetings open to the public should be held within the communities that will be most affected by a given project, plan, or policy
- When projects span a wide area, multiple meetings should be held at varying locations
- Strive to co-locate with existing and or already scheduled meetings to provide the public the greatest opportunity to participate

#### Notification

Any meeting held by MAPA that is open to the public will strive to meet or adhere to these core principles:

- Events will be posted on the MAPA website at least one week prior to the event date.
  - The notices will include, date, time, location, and pertinent information about projects/programs/policies.
  - The notice will include the phone number and primary contact email. This contact information will also serve as the contact information for special accommodations for language and or special physical accommodations.
- Public notices may be published in local newspaper(s) between 4 and 20 days prior to the meeting, as determined is necessary for the meeting or project.

#### **Language Accommodations**

An assessment of the population primarily impacted by a given project or effort will be done to determine the proportion of Limited English Proficiency (LEP) residents within the project area(s). If over 5% of the population in the area primarily speaks a language other than English, text-based materials will be provided in that language, and efforts will be made to provide translation services at meetings.

#### **Public Engagement Tools**

MAPA uses a variety of tools to engage the public. The following is a list of outreach tools that MAPA may put to use. This list is not exclusive, and engagement tools that are not currently included in this list may be explored to enhance public engagement efforts on any given project.

#### **Formats**



Text



Charts and graphs



**Images** 



Video

#### **Additional Accommodation Tools**

All meeting announcements include the policy statement in the sidebar, communicating that assistance can be provided to the Limited English Proficiency (LEP) population, people with disabilities, and others who may need assistance. This statement will be made available in any additional languages as determined to be relevant by the Language Assessment.

The ADA Coordinator and the process for filing an ADA complaint is identified in the Title VI Plan.

#### **Audiences of varying**



Abilities



Races and ethnicities



Languages



Social and economic status

### **MEETING ANNOUNCEMENT**

"Meetings of the Metropolitan Area Planning Agency are conducted in compliance with the Nebraska and Iowa Statutes of the Open Meetings Act."

#### **Platforms**



Print



Online



Mobile friendly

#### **Channels**



Social media



Website



Email



Partner organizations



Paid advertising

#### Metho



Surveys



**Public** appearances



Experiential involvement



Mapping tools



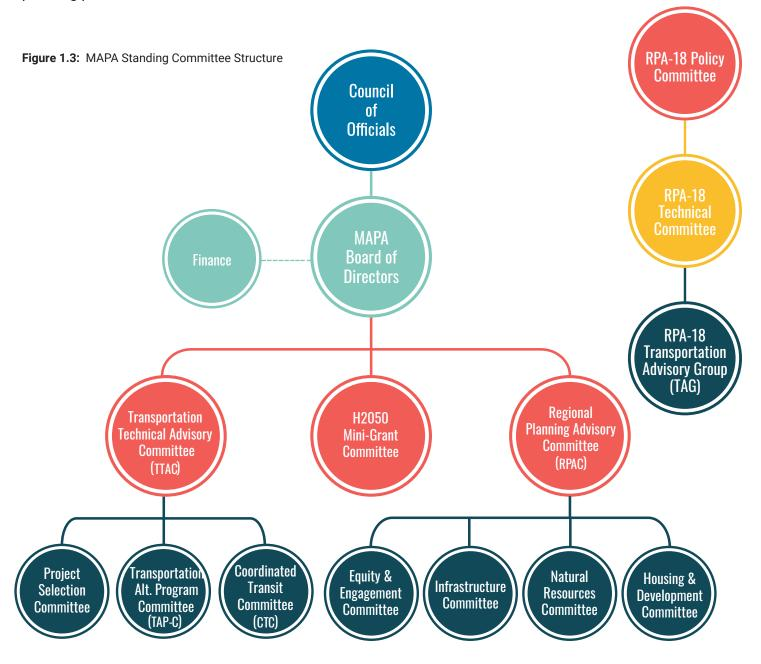
Scenario planning

# **Incorporating Public Comments** into MAPA Plans and Projects

Public input is a dynamic process that involves not only obtaining input, but ensuring its incorporation into the work product. All input will then be evaluated and analyzed for incorporation into the work product with any necessary or appropriate revisions to the product. This process will be continually evaluated and reviewed in-house as public participation is not static, and must always remain a top priority in the planning process.

# **Public Participation** for MAPA Committees

MAPA's established committee and subcommittee structure provides a regular venue where the public can provide input to the agency's activities. MAPA's policy boards and standing committees are always open to the public; public notices are posted in advance in the MAPA lobby display case and on the MAPA website. Figure 1.3 is a diagram of MAPA's committee structure.



#### **MAPA Committees**

MAPA hosts recurring meetings to conduct, coordinate, and develop policies for MAPA. In general, all meetings organized by MAPA, this includes all Board and Council of Officials, committees and subcommittees, are all free and open to the public to attend. Meetings of committees with decisionmaking power (COO, Board, TTAC and RPAC), are held in compliance with the Open Meetings Acts of lowa and Nebraska which requires that the general public have the opportunity to be notified and attend the meetings to provide input on matters under consideration by the committees.

Attendees at MAPA meetings may speak during public comment periods on subjects under discussion or otherwise relevant to the activities of MAPA. The Board and Council may request the name and address of the speaker as a condition of being allowed to speak. Only one speaker at a time will be allowed to address the Council or Board. Members of the public will be expected to conduct themselves in an appropriate manner so that a fair exchange of ideas between them and the Board and/or Council may take place. All members of the public can comment on all documents. This will continue to be stated specifically to encourage public participation. All plans are available for public review at the MAPA offices and website. Committee meetings will serve to satisfy formal comment periods and will be used, with the minimum timeframe noted in Figure 3.6, before studies reach conclusion.

MAPA takes meeting minutes which include the members present and absent, all actions taken, and a summary of all matters occurring during the meetings. The minutes are available on the MAPA website or at the MAPA office and are posted online after formal approval.

MAPA posts meeting information including agendas at a minimum of four days prior to the meeting on the MAPA website, and posts physical information and agendas at the MAPA lobby available for public review during normal business hours. See the PPP Executive Summary graphic for specific notification and other details regarding these meetings.

### MAPA Sub-Committees & Working Groups

TTAC sub-committees such as the **Project Selection** Committee (composed of TTAC members), the Coordinated Transit Committee (includes human service and paratransit agencies), and the Transportation Alternatives Program Committee (involves engineers, bike/pedestrian advocates, and planners) make recommendations to TTAC. Anyone is welcome to join and participate in these conversations but MAPA does not make public notices or post agendas publicly for these meetings.

Implementation of the Heartland 2050 Regional Vision has created several committees and working groups that bring various stakeholders from the public, non-profit and private sectors together as well. These committees include efforts to address issues related to Equity & Engagement, Housing Development, Infrastructure, and Natural **Resources.** Several working groups related to these committees focus on more specific areas of interest such as Local Food Systems and Community Forest Plan. Anyone is welcome to join and participate in these conversations which are reported ultimately to the Regional Planning Advisory Committee (RPAC), however, does not make public notices or post agendas publicly for these more informal conversations.

### Regional Planning Affiliation (RPA) 18

The Iowa Department of Transportation has designated 18 Regional Planning Affiliations (RPAs) that provide for regional transportation planning outside of urbanized areas. RPA-18 functions adjacent to the MAPA Board of Directors and committee structure. RPA-18 provides policy, program, professional and planning services for communities within the region.

RPA-18 is governed by the RPA-18 Policy Committee, composed of elected or appointed city, county and transit officials. Membership includes a county supervisor from Harrison, Mills, Pottawattamie and Shelby Counties, a mayor or city manager from Glenwood and Harlan, and the director of Southwest Iowa Transit Agency.

The RPA-18 Technical Committee provides technical support and analysis for the RPA-18 Policy Committee. This committee is composed of city public works, county engineering departments, county conservation representatives, and non-profit entities providing services within the region.

# **Public Involvement in Major Planning Activities**

MAPA utilizes the public involvement strategies discussed earlier in the plan to encourage public involvement in all of its processes, plans, and projects. This section of the PPP provides a summary of the public participation guidelines for the most common MAPA transportation planning products for the MPO and RPA

# Long Range Transportation Plan (LRTP)

Description:	The MPO Long Range Transportation Plan develops a long-term fiscally constrained vision for transportation improvements based upon a minimum 20 year planning horizon. The RPA Long Range Transportation Plan looks at the transportation projects for the RPA area over a 20 year period, it is not fiscally constrained unlike the MPO LRTP.			
Amended:	As needed			
Public Comment Period:	Amended LRTP = 7 days before TTAC/RPA and MAPA Board meetings (Minor) 30 days before TTAC/RPA and MAPA Board meetings (Major) Draft LRTP = 30 days between draft and final adoption			
Public Meeting:	A series of at least three public meetings (open houses, public hearing, etc) held during the 30-day public comment period. Additional public meetings shall have a public comment period of two weeks prior and two weeks following the meeting. The TTAC and Board of Directors meetings serve as the public meetings. Public comments is observed at the Board of Directors meeting.			
Public Involvement Strategies:	Inform the public and solicit public comments through the MAPA website, newsletter and social media platforms.  Create opportunities to comment at regularly scheduled MAPA Board, TTAC and RPAC meetings.			
	Post an electronic version of the Draft LRTP online and have a hard copy at the MAPA Office for public review.			
Public Participation Opportunities:	Comment on the draft and final planning documents via email, mail, and comment cards. Participate in public meetings.			
LRTP Amendment Process:	Discuss the amendment with appropriate subcommittees, before TTAC/RPA makes a recommendation to the Board to release the LRTP amendment for public review and comment.			
	Advertise the amendment in a local paper through a paid public notice, send a press release to area newspapers, television and radio stations, and post the information on the MAPA website.  Hold at least one public meeting for the amendment.  Email notification of the public comment period to identified outreach contacts including federal and state partners.			
	Address public comments to the maximum extent reasonable and include an appendix of public comments in the final approved LRTP.			
Thresholds:	<ul> <li>Minor LRTP Amendment</li> <li>Changes to anticipated funding or project categories</li> <li>Changes to project route or termini that are greater than ¼ of a mile</li> <li>Amendments to reflect changes to federal policy</li> <li>Amendments to reflect changes to state policy</li> <li>Major LRTP Amendment</li> <li>Changes to specific project funding levels that significantly impact fiscal constraint</li> <li>Changes to project route or termini that are greater than ¼ of a mile</li> <li>Adding a regionally significant project to the LRTP</li> <li>Adding or changing a federal funding source</li> </ul>			

# **Transportation Improvement Program (TIP)**

Description:	The Transportation Improvement Program (TIP) is a short term, four (4) year implementation plan for programming Federal-aid transportation projects. Separate TIP documents are created for the MAPA region and the RPA region. This document lists all federally funded or regionally significant transportation projects by year, phase of work, and funding source.
Amended:	Monthly as needed
Public Comment Period:	Prioritized project list = 30 days Draft TIP = 30 days (best practice for RPA) TIP Amendment = 7 days prior to TTAC or RPA Policy Committee meeting Emergency TIP Amendment = 24 hours of advance notice of emergency meeting *Only used for truly extraordinary circumstances Administrative Modifications = None
Public Meeting:	The TTAC and Board of Directors meetings serve as the public meetings. A public comment period is observed at the Board of Directors meeting.  The RPA Policy and Technical Committee acts as the public meeting for the RPA-18 TIP approval process.
Public Involvement	Publish a notice in local newspapers of the availability for public review and comment.
Strategies:	Discuss the document and its availability for review and comment in the MAPA newsletter.
	Send a flyer to the local governments stating the availability for public comment.
	Post an electronic version of the Draft TIP online and have a hard copy at the MAPA Office for public review.
Public Participation	Comment on prioritized project list and the draft TIP via email, mail, and comment cards.
Opportunities:	Comment on TIP amendments via email and mail.
	Participate in public meetings.
TIP Amendment Process:	Include the amendment with meeting materials emailed to TTAC and RPA Board members, posted on the MAPA website, and located in the MAPA lobby at least 7 days prior to the meeting.  Discuss amendment with MAPA Board of Directors, RPA Policy and Technical Committee and Transportation Technical Advisory Committee (TTAC).
	Address public comments to the maximum extent reasonable and include an appendix of public comments in the final approved TIP.
Emergency Amendment:	Occasionally, situations may arise when an emergency amendment to the TIP is necessary. An emergency amendment is an amendment that is processed on an expedited basis due to circumstances which cannot wait for the next TTAC, RPA, or MAPA Board of Directors meeting. Such amendments are only allowed by MAPA in cooperation with the States of Nebraska and Iowa, Federal Highway Administration and Federal Transit Administration (FHWA/FTA), and the local jurisdictions involved with the project(s).
	Emergency amendments are not used as a means of circumventing review by TTAC, RPA, or the public, but are only utilized in response to truly extraordinary circumstances in which expedited processing of an amendment of a non-controversial matter is necessary. If all parties involved with a project agree that an emergency amendment is necessary, then the amendment and documentation will be prepared by MAPA staff.

# **Unified Planning Work Program (UPWP)**

Description:	The Unified Planning Work Program (UPWP) governs the annual expenditures and services as the guiding document for an MPO's annual activities. This document tells the public what the MPO plans to do in the next fiscal year. It contains general information about agency strategies and projects that utilize Federal planning dollars.
Amended:	As needed
Public Comment Period:	Draft UPWP = 30 days Amendment = 7 days Administrative Modifications = None
Public Meeting:	The TTAC and Board of Directors meetings serve as the public meetings. A public comment period is observed at the Board of Directors meeting.
Public Involvement Strategies:	Post announcements at the MAPA Offices.  Discuss the Draft UPWP at MAPA TTAC and Board of Directors meetings both of which are open to the public.  Post an electronic version of the Draft UPWP online and have a hard copy at the MAPA Office for public review.
Public Participation Opportunities:	Comment on the draft UPWP via email, mail, and comment cards.  Comment on UPWP amendments via email, mail, and comment cards.  Participate in public meetings.
UPWP Amendment Process:	Include the amendment with meeting materials emailed to TTAC and Board members, posted on the MAPA website, and located in the MAPA lobby 7 days prior to the meeting.  Discuss amendment with MAPA Board of Directors and Transportation Technical Advisory Committee (TTAC).  Address public comments to the maximum extent reasonable and include an appendix of public comments in the final approved UPWP.

# **Coordinated Transit Plan (CTP)**

Description:	The Coordinated Transit Plan sets the goals and activities of the Coordinated Transit Committee and lays out the funding priorities for the region regarding the 5310 Program.	
Amended:	As needed	
Public Comment Period:	Draft CTP = 30 days Amendment = 7 days Administrative Modifications = None	
Public Meeting:	The CTC, TTAC, and Board of Directors meetings serve as the public meetings. A public comment period is observed at the Board of Directors meeting.	
Public Involvement Strategies:	Post announcements at the MAPA Offices.  Discuss the Draft CTP at MAPA CTC, TTAC, and Board of Directors meetings all of which are open to the public.  Post an electronic version of the Draft CTP online and have a hard copy at the MAPA Office for public review.	
Public Participation Opportunities:	Comment on the draft CTP via email, mail, and comment cards.  Comment on CTP amendments via email, mail, and comment cards.  Participate in public meetings.	
CTP Amendment Process:	Include the amendment with meeting materials emailed to TTAC and Board members, posted on the MAPA website, and located in the MAPA lobby 7 days prior to the meeting. Discuss amendment with MAPA Board of Directors and Transportation Technical Advisory Committee (TTAC).  Address public comments to the maximum extent reasonable and include an appendix of public comments in the final approved CTP.	

# **Public Participation Plan (PPP)**

Description:	The Public Participation Plan (PPP) outlines how MAPA will work to achieve essential public participation in all planning activities. It helps ensure consideration of the public's needs and preferences are incorporated into decisions.
Amended:	As needed
Public Comment Period:	Draft CTP = 30 days Amendment = 7 days Administrative Modifications = None
Public Meeting:	The TTAC, RPA, and Board of Directors meetings serve as the public meetings. A public comment period is observed at the Board of Directors meeting.
Public Involvement Strategies:	Post announcements at the MAPA Offices.
Strategies.	Post an electronic version of the Draft PPP online and have a hard copy at the MAPA Office for public review.
	Discuss the Draft PPP at MAPA TTAC, RPA, and Board of Directors meetings both of which are open to the public.
	Email the Title VI and Public Participation email lists about the opportunity to comment on the draft PPP.
	Mail a flyer detailing the opportunity to comment on the draft PPP to local governments and libraries.
Public Participation	Comment on draft PPP via email, mail, and comment cards.
Opportunities:	Comment on PPP amendments via email, mail, and comment cards.
	Participate in public meetings.
CTP Amendment Process:	TTAC or RPA recommendation and Board approval to release the draft amended PPP for public review and comment. Post the draft on the MAPA website.  Advertise the amendment in a local paper through a paid public notice, send a press release to area newspapers, television and radio stations, and post the information on the MAPA website.
	Email notification of the public comment period to identified outreach contacts.  Address public comments to the maximum extent reasonable and include an appendix of public comments in the final approved PPP.
Note:	*Annual status report of public participation efforts utilized to amend, update or overhaul the PPP as needed.

### **Evaluation**

MAPA strives to evaluate the effectiveness of the Public Participation Plan through various means. One way this will be accomplished is through an annual survey to members and the community to gauge the most effective tools and ways that the public accesses information. The overall Public Participation Plan will be evaluated for effectiveness and will incorporate new technology, best practices, and results of the annual status report every three years.

Furthermore, evaluation of overall knowledge regarding participation opportunities is important. For example, there are members of various existing MAPA committees who do not realize they can participate more fully in the process. Therefore, if MAPA can educate people about opportunities to participate and they do, the public participation process will be a success.

#### **MAPA** measures:

- Total number of public events (virtual and in-person)
- Total number of attendance
- Total newsletter views (open, bounce and click rates)
- interactions
- Total number of comments received for a project
- Total number of public notices
- Total media mentions, newstories
- Web traffic for MAPA and Heartland 2050 websites
- Geographic diversity of events

Evaluation Methods and Performance Goals Table 6.2 Evaluation Methods of the Public Participation Plan

Public Participation Tool	Evaluation Criteria	Performance Goal(s)	Methods to Meet Goal(s)
Public Participation Plan	Updated as required by law.	Update at least every 5 years	Update and incorporate improve- ment strategies from public partic- ipation evaluations/status repor
Newspaper Advertisements	Required by law. No measure	Increase number of participants/respondents indicating they saw the advertisement	Publish as required, place in prominent location if possible
Website	Number of website hits	Increase number of web hits over the course of each year	Include website address on all organizational products. Link to partner organizations
Newsletter	Feedback from public; number of returns	Maximum of 2% return rate per mailing	Update database with correct addresses
Public Forums/ Open House/ Public	Public Attendance*[Transit Access (10 pts) + ADA Accessibility (10 pts)] = N	Goal of 1,000 annual points for public forums/ open house/ public information meeting/ public hearing	Schedule at convenient times and locations. Use other public participation tools to increase awareness of meetings. Convene multiple meetings when possible.
Planning Document Distri- bution	Number of distribu- tion sites	100% distribution of vital documents to necessary parties	Distribution list to include county/ city government buildings, librar- ies, and online venue.

MAPA will continue to evaluate the effectiveness of the public participation tools outlined in this document. This will be accomplished by evaluating the methods compared to established performance goals on an annual basis. The results of the evaluation method will be incorporated in the subsequent Public Involvement Plan updates and will be included in the annual status report. If a major change is needed

in the public participation process, steps will be taken to amend, update, or overhaul the Public Participation Plan before the three-year timeframe is completed. Table 6.2 lists the evaluation methods which will be utilized in an annual status report created in cooperation between the Transportation Liaison and Communication Liaison.

# **Appendix A: Public Meeting Checklist**

\*\*All public meetings must ensure the public reasonable access to all local meetings, project records and information relating to the proposed and actual use of federal funds. All public meetings will be conducted in facilities that are accessible to person with disabilities. Attach documentation for each item.

\*\*Items on this checklist will be completed as deemed appropriate, as every activity listed below may not be suitable for every public meeting.

Meeting location:	1.	Schedule meeting (Date completed:). Meeting date:
Accessibility Is the meeting ADA accessible? Does it have transit access/located on a transit route? Create meeting deadline matrix (template attached) Meeting notices Newspaper of general circulation (Date completed:		Meeting location:
Does it have transit access/located on a transit route? Create meeting deadline matrix (template attached) Meeting notices Newspaper of general circulation (Date completed:). Paper(s) used: Note where comments can be sent if unable to attend meeting Post on MAPA website (Date completed:) Mail/Email (attach recipient list) (Date completed:) Site(s) used: Post on social media. (Date completed:). Site(s) used: Include availability of language assistance. Assistance needed: Make draft document available to public in conjunction with comment period and public notice MAPA and/or office (Date completed:) MAPA website(Date completed:)  Collect and review public input. Where comments received? Response(s) sent. (Date completed:)  Next Steps: Other considerations: Have areas that are traditionally underserved and low-income and minority populations been rear Who was contacted? (Date completed:)  Create brochure/flier (Date completed:)	2.	Accessibility
Create meeting deadline matrix (template attached) Meeting notices Newspaper of general circulation (Date completed:). Paper(s) used: Note where comments can be sent if unable to attend meeting Post on MAPA website (Date completed:) Mail/Email (attach recipient list) (Date completed:) Site(s) used: Article in What's Happening. Edition: Include availability of language assistance. Assistance needed: Make draft document available to public in conjunction with comment period and public notice MAPA and/or office (Date completed:)  Collect and review public input. Where comments received?	1.	Is the meeting ADA accessible?
Meeting notices  Newspaper of general circulation (Date completed:).  Paper(s) used:  Note where comments can be sent if unable to attend meeting  Post on MAPA website (Date completed:)  Mail/Email (attach recipient list) (Date completed:)  Post on social media. (Date completed:).  Site(s) used:  Article in What's Happening. Edition:  Include availability of language assistance. Assistance needed:  Make draft document available to public in conjunction with comment period and public notice MAPA and/or office (Date completed:)  MAPA website(Date completed:)  Collect and review public input.  Where comments received?  Response(s) sent. (Date completed:)  Next Steps:  Other considerations:  Have areas that are traditionally underserved and low-income and minority populations been read Who was contacted?  How were they contacted?	2.	Does it have transit access/located on a transit route?
1. Newspaper of general circulation (Date completed:).  Paper(s) used:	3.	Create meeting deadline matrix (template attached)
1. Paper(s) used:	4.	Meeting notices
Note where comments can be sent if unable to attend meeting Post on MAPA website (Date completed:)  Mail/Email (attach recipient list) (Date completed:)  Post on social media. (Date completed:).  Site(s) used:	1.	Newspaper of general circulation (Date completed:).
Note where comments can be sent if unable to attend meeting Post on MAPA website (Date completed:)  Mail/Email (attach recipient list) (Date completed:)  Post on social media. (Date completed:).  Site(s) used:	1.	Paper(s) used:
Mail/Email (attach recipient list) (Date completed:)  Post on social media. (Date completed:).  Site(s) used:	2.	Note where comments can be sent if unable to attend meeting
Post on social media. (Date completed:).  Site(s) used:	2.	Post on MAPA website (Date completed:)
1. Site(s) used:	3.	Mail/Email (attach recipient list) (Date completed:)
Article in What's Happening. Edition:	4.	Post on social media. (Date completed:).
Include availability of language assistance. Assistance needed:	1.	Site(s) used:
Make draft document available to public in conjunction with comment period and public notice  MAPA and/or office (Date completed:)  MAPA website(Date completed:)  Collect and review public input.  Where comments received?  Response(s) sent. (Date completed:)  Next Steps: Other considerations:  Have areas that are traditionally underserved and low-income and minority populations been real Who was contacted?  How were they contacted?  (Date completed:)  Create brochure/flier (Date completed:)	5.	Article in What's Happening. Edition:
MAPA and/or office (Date completed:)  MAPA website(Date completed:)  Collect and review public input.  Where comments received? Response(s) sent. (Date completed:)  Next Steps: Other considerations: Have areas that are traditionally underserved and low-income and minority populations been real Who was contacted? How were they contacted? (Date completed:)  Create brochure/flier (Date completed:)	6.	Include availability of language assistance. Assistance needed:
2. MAPA website(Date completed:)  1. Collect and review public input.  1. Where comments received?  2. Response(s) sent. (Date completed:)  3. Next Steps: Other considerations:  1. Have areas that are traditionally underserved and low-income and minority populations been real Who was contacted?  1. How were they contacted?  2. (Date completed:)  2. Create brochure/flier (Date completed:)	7.	Make draft document available to public in conjunction with comment period and public notice
2. MAPA website(Date completed:)  1. Collect and review public input.  1. Where comments received?  2. Response(s) sent. (Date completed:)  3. Next Steps: Other considerations:  1. Have areas that are traditionally underserved and low-income and minority populations been real Who was contacted?  1. How were they contacted?  2. (Date completed:)  2. Create brochure/flier (Date completed:)	1.	MAPA and/or office (Date completed:)
1. Where comments received?	2.	MAPA website(Date completed:)
1. Where comments received?	1	Collect and review public input
Next Steps: Other considerations:  Have areas that are traditionally underserved and low-income and minority populations been reach Who was contacted? How were they contacted? (Date completed:)  Create brochure/flier (Date completed:)		
Next Steps: Other considerations:  Have areas that are traditionally underserved and low-income and minority populations been reach Who was contacted? How were they contacted? (Date completed:)  Create brochure/flier (Date completed:)		Response(s) sent. (Date completed:)
Other considerations:  Have areas that are traditionally underserved and low-income and minority populations been read Who was contacted?  How were they contacted?  (Date completed:)  Create brochure/flier (Date completed:)		<del></del>
<ol> <li>Have areas that are traditionally underserved and low-income and minority populations been read Who was contacted?</li></ol>	3.	
Who was contacted?  How were they contacted?  (Date completed:)  Create brochure/flier (Date completed:)		
1. How were they contacted?	1.	
1. How were they contacted?		Who was contacted?
2. Create brochure/flier (Date completed:)	1.	How were they contacted?
	2.	(Date completed:)
3. Second Public Meeting – Status of Funded Activities (Date completed:)	2.	Create brochure/flier (Date completed:)
	3.	Second Public Meeting – Status of Funded Activities (Date completed:)

### **Appendix B: Glossary**

**Environmental Justice** - refers to the fair treatment and meaningful involvement of all people regardless of race, color, national origin, or income with respect to the development, implementation, and enforcement of environmental laws, regulations, and policies.

**FHWA -** Federal Highway Administration. An agency of the U.S. Department of Transportation responsible for funding highways and trails .

**FTA** - Federal Transit Administration. An agency of the U.S. Department of Transportation responsible for funding providing technical assistance to public transit systems.

Iowa DOT - Iowa Department of Transportation.

**ITS** - Intelligent Transportation Systems use computer, electronics, and communications technologies and management strategies – in an integrated manner – to provide traveler information that increases the safety and efficiency of the surface transportation system. ITS also provides useful, real-time information to system operators.

**LRTP** - Long Range Transportation Plan — a long range plan that identifies area transportation needs in light of projected growth patterns and broadly charts major capital investments for transportation system development to meet these projected needs.

**MPO** - Metropolitan Planning Organization – a planning body required by the federal government which is responsible for the transportation planning and project selection in its region. It provides a forum for cooperative decision making for the metropolitan planning area. The governor designates an MPO in every urbanized area with a population of more than 50,000. MAPA has been designated this area's MPO by the governors of both Nebraska and Iowa.

MSA – Metropolitan Statistical Area is an area defined by the Office of Management and Budget as a federal statistical standard. An area qualifies as an MSA in one of two ways: if there is a city of at least 50,000 population, or an urbanized area of at least 50,000 population and a metropolitan population of at least 100,000. An MSA must contain a county with the main city and may include additional counties that meet specific criteria concerning economic and social ties to the central city. The MSA in this region consists of Douglas, Cass, Sarpy, Saunders, and Washington counties in Nebraska and Harrison, Mills, and Pottawattamie counties in Iowa.

**NDOT** – Nebraska Department of Transportation.

**NEPA** -The National Environmental Policy Act of 1969 is the basic national charter for protection of the environment. It established procedures that all federal agencies are required to implement to make environmental consideration a part of an agency's decision-making process. NEPA requires all federal agencies to take into account environmental consequences when making decisions that could be

considered "major federal actions." Federal agencies must assess the environmental consequences of proposed actions and consider that information when making decisions.

**Public Participation Plan (PPP)** - A Public Participation Plan outlines how an organization will work to achieve public participation in all planning activities. Public participation is an integral part of the planning process. It helps ensure consideration of the public's needs and preferences are incorporated into decisions. According to the Federal Highway Administration of the U.S. Department of Transportation, "Successful public participation is a continuous process, consisting of a series of activities and actions to both inform the public and stakeholders and to obtain input from them which influence decisions that affect their lives... Public participation activities provide more value when they are open, relevant, timely, and appropriate for the intended goal of the public involvement process. Providing a balanced approach with representation of all stakeholders and including measures to seek out and consider the needs of all stakeholders, especially those that are traditionally underserved by past and current transportation programs, facilities, or services."

**RTIP** - Rural Transportation Improvement Program is the spending plan for funding expected over the next six years from all sources for transportation projects of all types in the Regional Planning Affiliation-18 (RPA-18).

**STBG** - Surface Transportation Block Grants – a federal funding program for roads that may be spent by states and localities for any roads that are not functionally classified as local or rural minor collectors. Funds may be used for a wide variety of purposes, but at least ten percent must be spent on enhancement projects.

**TIP** - Transportation Improvement Program is the spending plan for funding expected from all sources for transportation projects of all types in the MAPA Transportation Study Area over the next six years. MAPA prepares the TIP annually based on information submitted by local and state governments.

**Title VI of the Civil Rights Act of 1964** - "No person in the United States shall, on the grounds of race, color or national origin be excluded from participation in, be denied the benefits of, or be subjected to discrimination under any program or activity receiving federal financial assistance"

**TMA** – Transportation Management Area – MPOs with a population more than 200,000, like the MAPA region, are deemed Transportation Management Areas (TMA) in federal law.

**TTAC** - Transportation Technical Advisory Committee is a MAPA committee, comprised of a broad representation of MAPA member jurisdictions. The TTAC reviews the LRTP and projects submitted for funding through the TIP and makes recommendations to the MAPA Board of Directors.

**U.S. DOT** - United States Department of Transportation is the federal cabinet-level agency with responsibility for highways, mass transit, aviation, and ports. It is headed by the Secretary of Transportation. The DOT includes the FHWA and FTA among others.

# Appendix C: Environmental Justice (EJ) & Limited English Proficiency (LEP) Outreach Organizations

Organization		Organization	
Name:	100 Black Men-Omaha Inc	Name:	Lakeview Bible Church
Contact Name:	Rick Bell	Contact Name:	David Holton
Street Address:	2221 N 24th St	Street Address:	1651 Avenue Q
City, State ZIP:	Omaha, NE NE 68110	City, State ZIP:	Carter Lake, IA 51510
Phone:	402-934-7065	Phone:	712-347-6440
Website:	100blackmenomaha.org	Website:	NA
Organization		Organization	Midlands Bible Baptist
Name:	American Legion	Name:	Church
Contact Name:	Jim Zach	Contact Name:	David Lydick
Street Address:	4830 S 21st St	Street Address:	2407 Chandler Rd E
City, State ZIP:	Omaha, NE 68107	City, State ZIP:	Bellevue, NE 68005
Phone:	402-731-5185	Phone:	402-731-5932
Website:	NA	Website:	midlandsbbc.org
Organization		Organization	Midland's Latino Comm
Name:	Assembly of God South Side	Name:	Devmnt
Contact Name:	Charles Davis	Contact Name:	Marta Londono
Street Address:	4815 Harrison St	Street Address:	4923 S 24th St
City, State ZIP:	Omaha, NE 68157	City, State ZIP:	Omaha, NE 68107
Phone:	402-733-6583	Phone:	402-933-4466
Website:	NA	Website:	NA
Organization		Organization	Miracle Hills Community
Name:	Associated Builders	Name:	Bapt
Contact Name:	Dick Johnson	Contact Name:	Kevin Walden
Street Address:	2602 Harney St	Street Address:	11244 Blondo St
City, State ZIP:	Omaha, NE 68131	City, State ZIP:	Omaha, NE 68164
Phone:	402-344-4258	Phone:	402-492-8374
Website:	NA	Website:	mhchurch.org
Organization	Bellevue Chamber of	Organization	
Name:	Commerce	Name:	Mt View Boys & Girls Club
Contact Name:	Jim Ristow	Contact Name:	Thomas Linnell
Street Address:	1102 Galvin Rd S	Street Address:	5322 N 52nd St
City, State ZIP:	Bellevue, NE 68005	City, State ZIP:	Omaha, NE 68104
Phone:	402-291-5216	Phone:	402-208-3833
Website:	bellevuenebraska.com	Website:	www.bgcomaha.org

Organization		Organization	
Name:	Bellevue Community Church	Name:	Native Omahans Club Inc
Contact Name:	Rick Jashinske	Contact Name:	NA
Street Address:	8601 S 36th St	Street Address:	3819 1/2 N 24th St
City, State ZIP:	Bellevue, NE 68147	City, State ZIP:	Omaha, NE 68110
Phone:	402-733-0136	Phone:	402-457-5974
Website:	NA	Website:	NA
Organization		Organization	Omaha Community
Name:	Building Bright Futures	Name:	Foundation
Contact Name:		Contact Name:	Mike Leighton
Street Address:	1004 Farnam St # 102	Street Address:	302 S 36th St # 100
City, State ZIP:	Omaha, NE 68102	City, State ZIP:	Omaha, NE 68131
Phone:	402-715-4145	Phone:	402-342-3458
Website:	buildingbrightfutures.net	Website:	omahafoundation.org
Organization		Organization	
Name:	Calvary Christian Church	Name:	Omaha Gospel Hall Church
Contact Name:	Scott Beckenhauer	Contact Name:	Mark Fitch
Street Address:	10100 Cedar Island Rd	Street Address:	5622 N 69th St
City, State ZIP:	Bellevue, NE 68123	City, State ZIP:	Omaha, NE 68104
Phone:	402-293-1700	Phone:	402-571-5983
Website:	calvarychristianchurch.org	Website:	NA
Organization	Camara De Comercio Y	Organization	Omaha Together One
Name:	Hispana	Name:	Community
Contact Name:	NA	Contact Name:	Paul Turner
Street Address:	4018 L St	Street Address:	3647 Lafayette Ave
City, State ZIP:	Omaha, NE 68107	City, State ZIP:	Omaha, NE 68131
Phone:	402-933-0384	Phone:	402-344-4401
Website:	NA	Website:	otoc.org
Organization		Organization	
Name:	Chamber of Commerce	Name:	
Contact Name:	Bob Mundt	Contact Name:	Lizabet Arellano
Street Address:	7 N 6th St	Street Address:	5017 Leavenworth St., Suite 101
City, State ZIP:	Council Bluffs, IA 51503	City, State ZIP:	Omaha, NE 68106
Phone:	712-325-1000	Phone:	402-502-1207
Website:	councilbluffsiowa.com	Website:	ahecomaha.org
Organization		Organization	
Name:	Church of Christ	Name:	Open Door Mission
Contact Name:	Adam Dollen	Contact Name:	Candace Gregory
Street Address:	2800 Twin City Dr # 3-6r	Street Address:	2828 N 23rd St E
City, State ZIP:	Council Bluffs, IA 51501	City, State ZIP:	Omaha, NE 68110
Phone:	712-256-6496	Phone:	402-422-1111
Website:	NA	Website:	opendoormission.org

Organization		Organization	
Name:	Church of the Nazarene	Name:	Pilgrim Christian Church
Contact Name:	Dan Cole	Contact Name:	NA
Street Address:	8206 Blondo St	Street Address:	2818 N 70th St
City, State ZIP:	Omaha, NE 68134	City, State ZIP:	Omaha, NE 68104
Phone:	402-393-8040	Phone:	402-556-2325
Website:	omahacentral.org	Website:	NA NA
Organization		Organization	Presbyterian Church of
Name:	Community Baptist Church	Name:	Master
Contact Name:	NA	Contact Name:	John D Hansen
Street Address:	8019 N 31st St	Street Address:	10710 Corby Cir
City, State ZIP:	Omaha, NE 68112	City, State ZIP:	Omaha, NE 68164
Phone:	402-457-4400	Phone:	402-498-0871
Website:	NA	Website:	pcmwindow.org
Organization	Developmental Services of	Organization	
Name:	Iowa	Name:	Prince of Peace Church
Contact Name:	Tonya Fustos	Contact Name:	Smart Smartt
Street Address:	535 W Broadway # 202	Street Address:	7818 Raven Oaks Dr
City, State ZIP:	Council Bluffs, IA 51503	City, State ZIP:	Omaha, NE 68152
Phone:	712-242-0533	Phone:	402-572-1028
Website:	dsiowa.com	Website:	NA
Organization	Downtown Improvement Dist	Organization	
Name:	Assn	Name:	South Omaha Business Assn
Contact Name:	Shelley Kiel	Contact Name:	Jean Mill
Street Address:	1620 Dodge St # 140	Street Address:	4827 S 24th St
City, State ZIP:	Omaha, NE 68102	City, State ZIP:	Omaha, NE 68107
Phone:	402-916-1796	Phone:	402-731-8828
Website:	NA	Website:	NA
Organization		Organization	
Name:	Dundee Presbyterian Church	Name:	Spiritual Science Church
Contact Name:	Robert Jordan	Contact Name:	NA
Street Address:	5312 Underwood Ave	Street Address:	321 Hascall St
City, State ZIP:	Omaha, NE 68132	City, State ZIP:	Omaha, NE 68108
Phone:	402-558-2330	Phone:	402-345-0101
Website:	dpcomaha.org	Website:	NA
Organization	Economic Development	Organization	St Andrews Episcopal
Name:	Council	Name:	Church
Contact Name:	Rod Moseman	Contact Name:	John Schaefer
Street Address:	1301 Harney St	Street Address:	925 S 84th St
City, State ZIP:	Omaha, NE 68102	City, State ZIP:	Omaha, NE 68114
Phone:	402-346-5905	Phone:	402-391-1950
		Website:	standrewsomaha.org

Overenization		Overenization	
Organization Name:	Empowerment Network	Organization Name:	St Bernard Church
Contact Name:	Vicki Quaites-Ferris	Contact Name:	G Melchior
Street Address:	105 N. 31 <sup>st</sup> Ave. Ste. 101	Street Address:	3601 N 65th St
	Omaha, NE 68131		Omaha, NE 68104
City, State ZIP: Phone:	402-502-5153	City, State ZIP: Phone:	402-551-0269
Website:		Website:	NA
Organization	Empoweromaha.com	Organization	INA
Name:	Family Housing Authority	Name:	St Joan of Arc Church
Contact Name:	Teresa Hunter	Contact Name:	Daniel Soltys
Street Address:	2401 Lake St # 201	Street Address:	3122 S 74th St
City, State ZIP:	Omaha, NE 68111	City, State ZIP:	Omaha, NE 68124
Phone:	402-934-6603	Phone:	402-393-2005
Website:	fhasinc.org	Website:	NA
Organization	masinc.org	Organization	St Matthew Lutheran
Name:	First Assembly of God	Name:	Church
Contact Name:	Shawn Oberg	Contact Name:	Glen Thomas
Street Address:	3320 Harry Langdon Blvd	Street Address:	1725 S 60th St
City, State ZIP:	Council Bluffs, IA 51503	City, State ZIP:	Omaha, NE 68106
Phone:	712-323-7721	Phone:	402-556-7030
Website:	cbfirstassembly.org	Website:	smlutheran.com
Organization	, , ,	Organization	
Organization Name:	Florence Christian Church	Organization Name:	Trinity United Methodist Church
_	, -	_	Trinity United Methodist
Name:	Florence Christian Church	Name:	Trinity United Methodist Church
Name: Contact Name:	Florence Christian Church Jeff Hicks	Name: Contact Name:	Trinity United Methodist Church Charlotte Abram
Name: Contact Name: Street Address:	Florence Christian Church  Jeff Hicks  7300 North Ridge Dr	Name: Contact Name: Street Address:	Trinity United Methodist Church Charlotte Abram 6001 Fontenelle Blvd
Name: Contact Name: Street Address: City, State ZIP:	Florence Christian Church  Jeff Hicks 7300 North Ridge Dr  Omaha, NE 68112	Name: Contact Name: Street Address: City, State ZIP:	Trinity United Methodist Church Charlotte Abram 6001 Fontenelle Blvd Omaha, NE 68111
Name: Contact Name: Street Address: City, State ZIP: Phone:	Florence Christian Church  Jeff Hicks 7300 North Ridge Dr  Omaha, NE 68112  402-455-8082	Name: Contact Name: Street Address: City, State ZIP: Phone:	Trinity United Methodist Church Charlotte Abram 6001 Fontenelle Blvd Omaha, NE 68111 402-455-6379
Name: Contact Name: Street Address: City, State ZIP: Phone: Website:	Florence Christian Church  Jeff Hicks 7300 North Ridge Dr  Omaha, NE 68112  402-455-8082	Name: Contact Name: Street Address: City, State ZIP: Phone: Website: Organization Name:	Trinity United Methodist Church Charlotte Abram 6001 Fontenelle Blvd Omaha, NE 68111 402-455-6379
Name: Contact Name: Street Address: City, State ZIP: Phone: Website: Organization	Florence Christian Church  Jeff Hicks 7300 North Ridge Dr  Omaha, NE 68112  402-455-8082  florencechristianchurch.com	Name: Contact Name: Street Address: City, State ZIP: Phone: Website: Organization	Trinity United Methodist Church Charlotte Abram 6001 Fontenelle Blvd Omaha, NE 68111 402-455-6379 NA
Name: Contact Name: Street Address: City, State ZIP: Phone: Website: Organization Name:	Florence Christian Church  Jeff Hicks 7300 North Ridge Dr  Omaha, NE 68112  402-455-8082 florencechristianchurch.com  Goodwill	Name: Contact Name: Street Address: City, State ZIP: Phone: Website: Organization Name:	Trinity United Methodist Church Charlotte Abram 6001 Fontenelle Blvd Omaha, NE 68111 402-455-6379 NA VFW Post
Name: Contact Name: Street Address: City, State ZIP: Phone: Website: Organization Name: Contact Name:	Florence Christian Church  Jeff Hicks 7300 North Ridge Dr  Omaha, NE 68112  402-455-8082 florencechristianchurch.com  Goodwill  Diane Cich	Name: Contact Name: Street Address: City, State ZIP: Phone: Website: Organization Name: Contact Name:	Trinity United Methodist Church Charlotte Abram 6001 Fontenelle Blvd Omaha, NE 68111 402-455-6379 NA  VFW Post Al Bernside
Name: Contact Name: Street Address: City, State ZIP: Phone: Website: Organization Name: Contact Name: Street Address:	Florence Christian Church  Jeff Hicks 7300 North Ridge Dr Omaha, NE 68112 402-455-8082 florencechristianchurch.com  Goodwill Diane Cich 1616 Capitol Ave	Name: Contact Name: Street Address: City, State ZIP: Phone: Website: Organization Name: Contact Name: Street Address:	Trinity United Methodist Church Charlotte Abram 6001 Fontenelle Blvd Omaha, NE 68111 402-455-6379 NA  VFW Post Al Bernside 100 Locust St
Name: Contact Name: Street Address: City, State ZIP: Phone: Website: Organization Name: Contact Name: Street Address: City, State ZIP: Phone: Website:	Florence Christian Church  Jeff Hicks 7300 North Ridge Dr  Omaha, NE 68112  402-455-8082 florencechristianchurch.com  Goodwill  Diane Cich 1616 Capitol Ave  Omaha, NE 68102  402-342-4720 goodwillomaha.org	Name: Contact Name: Street Address: City, State ZIP: Phone: Website: Organization Name: Contact Name: Street Address: City, State ZIP: Phone: Website:	Trinity United Methodist Church Charlotte Abram 6001 Fontenelle Blvd Omaha, NE 68111 402-455-6379 NA  VFW Post Al Bernside 100 Locust St Carter Lake, IA 51510
Name: Contact Name: Street Address: City, State ZIP: Phone: Website: Organization Name: Contact Name: Street Address: City, State ZIP: Phone: Website: Organization	Florence Christian Church  Jeff Hicks 7300 North Ridge Dr  Omaha, NE 68112  402-455-8082 florencechristianchurch.com  Goodwill  Diane Cich 1616 Capitol Ave  Omaha, NE 68102  402-342-4720 goodwillomaha.org  Greater Omaha Chamber-of	Name: Contact Name: Street Address: City, State ZIP: Phone: Website: Organization Name: Contact Name: Street Address: City, State ZIP: Phone: Website: Organization	Trinity United Methodist Church Charlotte Abram 6001 Fontenelle Blvd Omaha, NE 68111 402-455-6379 NA  VFW Post Al Bernside 100 Locust St Carter Lake, IA 51510 712-347-6969 vfw.org
Name: Contact Name: Street Address: City, State ZIP: Phone: Website: Organization Name: Contact Name: Street Address: City, State ZIP: Phone: Website: Organization	Florence Christian Church  Jeff Hicks 7300 North Ridge Dr Omaha, NE 68112 402-455-8082 florencechristianchurch.com  Goodwill Diane Cich 1616 Capitol Ave Omaha, NE 68102 402-342-4720 goodwillomaha.org Greater Omaha Chamber-of Commerce	Name: Contact Name: Street Address: City, State ZIP: Phone: Website: Organization Name: Contact Name: Street Address: City, State ZIP: Phone: Website: Organization	Trinity United Methodist Church Charlotte Abram 6001 Fontenelle Blvd Omaha, NE 68111 402-455-6379 NA  VFW Post Al Bernside 100 Locust St Carter Lake, IA 51510 712-347-6969 vfw.org  Victory Fellowship Church
Name: Contact Name: Street Address: City, State ZIP: Phone: Website: Organization Name: Contact Name: Street Address: City, State ZIP: Phone: Website: Organization Name: Contact Name:	Florence Christian Church  Jeff Hicks 7300 North Ridge Dr Omaha, NE 68112 402-455-8082 florencechristianchurch.com  Goodwill Diane Cich 1616 Capitol Ave Omaha, NE 68102 402-342-4720 goodwillomaha.org Greater Omaha Chamber-of Commerce David Brown	Name: Contact Name: Street Address: City, State ZIP: Phone: Website: Organization Name: Contact Name: Street Address: City, State ZIP: Phone: Website: Organization Name: Contact Name:	Trinity United Methodist Church Charlotte Abram 6001 Fontenelle Blvd Omaha, NE 68111 402-455-6379 NA  VFW Post Al Bernside 100 Locust St Carter Lake, IA 51510 712-347-6969 vfw.org  Victory Fellowship Church Lonnie Parton
Name: Contact Name: Street Address: City, State ZIP: Phone: Website: Organization Name: Contact Name: Street Address: City, State ZIP: Phone: Website: Organization Name: Contact Name: Street Address:	Florence Christian Church  Jeff Hicks 7300 North Ridge Dr Omaha, NE 68112  402-455-8082 florencechristianchurch.com  Goodwill Diane Cich 1616 Capitol Ave Omaha, NE 68102  402-342-4720 goodwillomaha.org Greater Omaha Chamber-of Commerce David Brown 1301 Harney St	Name: Contact Name: Street Address: City, State ZIP: Phone: Website: Organization Name: Contact Name: Street Address: City, State ZIP: Phone: Website: Organization Name: Contact Name: Street Address:	Trinity United Methodist Church  Charlotte Abram 6001 Fontenelle Blvd Omaha, NE 68111 402-455-6379 NA  VFW Post Al Bernside 100 Locust St Carter Lake, IA 51510 712-347-6969 vfw.org  Victory Fellowship Church Lonnie Parton PO Box 1843
Name: Contact Name: Street Address: City, State ZIP: Phone: Website: Organization Name: Contact Name: Street Address: City, State ZIP: Phone: Website: Organization Name: Contact Name: Street Address: City, State ZIP: Contact Name: Contact Name: Contact Name: Street Address: City, State ZIP:	Florence Christian Church  Jeff Hicks 7300 North Ridge Dr Omaha, NE 68112 402-455-8082 florencechristianchurch.com  Goodwill Diane Cich 1616 Capitol Ave Omaha, NE 68102 402-342-4720 goodwillomaha.org Greater Omaha Chamber-of Commerce David Brown 1301 Harney St Omaha, NE 68102	Name: Contact Name: Street Address: City, State ZIP: Phone: Website: Organization Name: Contact Name: Street Address: City, State ZIP: Phone: Website: Organization Name: Street Address: City, State ZIP: Phone: Street Address: Contact Name: Contact Name: Street Address: City, State ZIP:	Trinity United Methodist Church Charlotte Abram 6001 Fontenelle Blvd Omaha, NE 68111 402-455-6379 NA  VFW Post Al Bernside 100 Locust St Carter Lake, IA 51510 712-347-6969 vfw.org  Victory Fellowship Church Lonnie Parton PO Box 1843 Council Bluffs, IA 51503
Name: Contact Name: Street Address: City, State ZIP: Phone: Website: Organization Name: Contact Name: Street Address: City, State ZIP: Phone: Website: Organization Name: Contact Name: Street Address:	Florence Christian Church  Jeff Hicks 7300 North Ridge Dr Omaha, NE 68112  402-455-8082 florencechristianchurch.com  Goodwill Diane Cich 1616 Capitol Ave Omaha, NE 68102  402-342-4720 goodwillomaha.org Greater Omaha Chamber-of Commerce David Brown 1301 Harney St	Name: Contact Name: Street Address: City, State ZIP: Phone: Website: Organization Name: Contact Name: Street Address: City, State ZIP: Phone: Website: Organization Name: Contact Name: Street Address:	Trinity United Methodist Church  Charlotte Abram 6001 Fontenelle Blvd Omaha, NE 68111 402-455-6379 NA  VFW Post Al Bernside 100 Locust St Carter Lake, IA 51510 712-347-6969 vfw.org  Victory Fellowship Church Lonnie Parton PO Box 1843

Organization		Organization	
Name:	Justice for Our Neighbors	Name:	YMCA
Contact Name:	Emiliano Lerda	Contact Name:	Staci Gowan
Street Address:	2418 E St	Street Address:	1111 Fort St
City, State ZIP:	Omaha, NE 68107	City, State ZIP:	Omaha, NE 68110
Phone:	402-898-1349	Phone:	402-339-9861
Website:	jfon-ne.org	Website:	metroymca.org
Organization			
Name:	Keep Omaha Beautiful Inc		
Contact Name:	Cindy Smilley		
Street Address:	1819 Farnam St # 306		
City, State ZIP:	Omaha, NE 68102		
Phone:	402-444-7774		
Website:	knb.org		

# **Appendix D: Resource Agencies and Interested Parties**

The table below displays the various resource agencies and interested parties which were contacted for the development of this plan and will be contacted for future plan developments. This list will evolve continually as more organizations are identified.

Resource Age	encies						
Agency Type	Organization	Full Name	Title	Email	Street Address	City, State ZIP	Phone
					901 Locust Street	Kansas City, MO	
Federal	FTA Region VII	Daniel Nguyen	Community Planner	Daniel.Nguyen@dot.gov	Suite 404	64106	(816) 329-3920
Federal	FHWA- Iowa	Darla Hugaboom	Transportation Planner	darla.hugaboom@dot.gov	105 6th Street	Ames, IA 50010	(515) 233-7305
					100 Centennial Mall North,	Lincoln, NE	
Federal	FHWA- Nebraska	Justin Luther	Transportation Planner	Justin.Luther@dot.gov	Room 220	68508-3803	(402) 742-8464
Federal	US Army Corps of Engineers			dll-cenwo-pao@usace.army.mil	1616 Capitol Ave., Ste. 9000	Omaha, NE 68102	(402) 995-2417
	US Environmental						
	Protection Agency-						
Federal	Nebraska	Sara Morgan	Health Program Manager	sara.morgan@nebraska.gov	100 Centennial Mall N	Lincoln, NE 68508	(402) 471-3121
	US Environmental						
Fodoral	Protection Agency-	Dob Duo		due rehert@ene reu	201 Contonnial Mall C	Lincoln NF COFOO	(013) 551 7605
Federal	Regional US Fish and Wildlife	Bob Dye	+	dye.robert@epa.gov	301 Centennial Mall S	Lincoln, NE 68508	(913) 551-7605
Federal	Service- Iowa Office			RockIsland@fws.gov	1511 47th Avenue	Moline, IL 61265	(515) 928-2523
reactar	US Fish and Wildlife			Nockisiana@1ws.gov	1311 47 til Avenue	Grand Island, NE	(308) 382-6468
Federal	Service- Nebraska Office	Michael D. George	Field Supervisor	mike george@fws.gov	203 W 2nd St	68801	ext: 12
		, and the second	Statewide Planning				
			Coordinator				
State	IDOT	Andrea White	Planning Team	andrea.white@iowadot.us	800 Lincoln Way	Ames, IA 50010	(515) 239-1210
			District Transportation				
State	IDOT	Scott Suhr	Planner	scott.suhr@ iowadot.us	2210 E. 7th St.	Atlantic, IA 50022	(712) 243-7627
State	IDOT	Scott Schram	District Engineer	scott.schram @ iowadot.us			712-243-3355
	Iowa Department of		General Press/Media			Des Moines, IA	
State	Environmental Quality	Kevin Baskins	Contact	Kevin.Baskins@dnr.iowa.gov	502 E. 9th Street	50319-0034	(515) 281-8395
<b>6.</b> .	Iowa Department of	5 1			7405 1114 7014 1	Johnston, IA	(545) 252 4622
State	Veterans' Affairs	Robert King	Executive Director	Robert.king@iowa.gov	7105 NW 70th Ave.	50131-1824	(515) 252-4698
State	lowa Economic Development Authority	Tina Hoffman	Communications Director	communications@iowa.gov	200 East Grand Avenue	Des Moines, Iowa 50309	(515) 725-3150
State	Iowa State Historical	Tilla HOIIIIlali	Director, Iowa Department	communications@iowa.gov	200 Last Grand Avenue	Des Moines,	(313) 723-3130
State	Society	Mary Cownie	of Cultural Affairs	Mary.Cownie@iowa.gov	600 East Locust	lowa, 50319	(515) 281-7471
- State	Iowa Transportation	mary comme	0. 64.64.4.7.1.4.19	a. y.eeee .e.ua.ge .	000 2001 200001	10114) 50525	(010) 101 / 1/1
State	Commission	Kathy Fehrman	Commissioner	Kathy.Fehrman@dot.iowa.gov			(308) 530-5331
	Iowa Workforce	,		, = 3		Council Bluffs,	, ,
State	Development, Region 13			Region13.Web@iwd.iowa.gov	300 W. Broadway, Suite 13	Iowa 51503	(712) 242-2100
			Highway Planning				
State	NDOR	Craig Wackner	Manaager	craig.wacker@nebraska.gov	1400 NE Hwy 2	Lincoln, NE 68509	(402) 479-4623
State	NDOR	Kaine McClelland	GIS	kaine.mcclelland@nebraska.gov	1400 NE Hwy 2	Lincoln, NE 68509	

State	NDOR	Mike Owen	Division Engineer	mike.owen@nebraska.gov	1500 NE Hwy 2	Lincoln, NE 68509	(402) 479-4795
State	NDOR	Tim Weander	District Engineer	tim.weander@nebraska.gov	4425 S 108th St	Omaha, NE 68145	402-595-2534
State	NDOR	Tom Goodbarn	District Engineer	thomas.goodbarn@nebraska.gov	302 Superior St	Lincoln NE 68521	402-471-0850
State	Nebraska Department of Economic Development	Lara Huskey	Deputy Director	lara.huskey@nebraska.gov	300 S 68th St Pl	Lincoln, NE 68510	(402) 471-3759
State	Nebraska Department of Environmental Quality			NDEQ.moreinfo@Nebraska.gov	8901 South 154th Street, Suite 5	Omaha, NE 68138-3621	(402) 595-1766
State	Nebraska Department of Veterans' Affairs	John Hilgert	Director	john.hilgert@nebraska.gov	PO Box 95083	Lincoln NE 68509- 5083	(402) 471-2458
State	Nebraska Dept. of Labor	Phil Baker	Director	Phil.Baker@nebraska.gov	550 South 16th Street	Lincoln, NE 68508	(402) 471-9964
State	Nebraska Game and Parks Commission	Jerry Kane	Public Information Officer	jerry.kane@nebraska.gov	1212 Bob Gibson Blvd.	Omaha, NE 68108-2020	(402) 595-2144
State	Nebraska State Historical Preservation Office	Michael J. Smith	Director / CEO	michael.smith@nebraska.gov	1500 R Street	Lincoln, NE 68501	(402) 471-4745
Local	Bellevue Chamber Of Commerce	Jim Ristow	President & CEO	president@bellevuenebraska.com	1102 South Galvin Rd.	Bellevue, NE 68005	(402) 898-3000
Local	Council Bluffs Chamber of Commerce	Bob Mundt	President/CEO	BMundt@councilbluffsiowa.com	149 W. Broadway	Council Bluffs, IA 51503	(712) 325-1000
Local	Greater Omaha Chamber Gretna Chamber of	David Brown	President and CEO	dbrown@omahachamber.org	1301 Harney St.	Omaha, NE 68102	(402) 346-5297
Local	Commerce La Vista Chamber of	Lisa Halker	Administrative Assistant	info@gretnachamber.com	204 North McKenna Avenue	Gretna, NE 68028 La Vista, NE	(402) 332-3535
Local	Commerce			carol@lavistachamber.org	7536 S. 84th St. Suite B 4501 Abbott Drive, Suite 2300	68128-2198 Omaha, Ne	(402) 339-2078
Local	Omaha Airport Authority	Dave Amdor	Assistant Controller Director of Planning and	dave.amdor@flyoma.com	Eppley Airfield	68110-2689 Omaha, NE	(402) 661-8012
Local	Omaha Airport Authority Pottawattamie County	Dave Roth	Engineering	dave.roth@flyoma.com	4501 Abbott Dr, 2300	68110 Council Bluffs, IA	
Local	Development Corporation  Ralston Chamber of	Amy Recker	Executive Director	arecker@councilbluffsiowa.com	PO Box 1565	51502-1565	(712) 256-5624
Local	Commerce	Tara Lea	President	tlea@ralstonareachamber.org	5505 Miller Ave	Ralston, NE 68127	(402) 339-7737
Local	Sarpy County Chamber of Commerce	Annisa Visty- Witthrow	Office & Communications  Manager	chamber@sarpychamber.org	7775 Olson Dr	Papillion, NE 68046	(402) 339-3050
Freight	Burlington Northern	Andy Williams	Director of Public Affairs	andy.williams@bnsf.com			(817) 867-6369
Freight	Union Pacific	Kelli O'Brien	Director, Public Affairs	kobrien@up.com	1400 Douglas Street	Omaha, NE 68179	(402) 544-4749
Freight	Werner Trucking	Dick Reiser	VP	reiser@werner.com	14507 Frontier Road	Omaha, NE 68138	
Freight	Iowa Trucking Association	Brenda Neville	president	brenda@iowamotortruck.com	717 E Court Ave	Des Moines, IA 50309	(515) 244-5193
Freight	Nebraska Trucking Association	Larry Johnson	president	ljohnson@nebtrucking.com	1701 K St	Lincoln, NE 68508	(402) 476-8504
Tribal Lands	Assiniboine and Sioux Tribes of the Fort Peck Indian Reservation	Floyd Azure	Chairman	cultres@nemontel.net	P.O. Box 1027	Poplar, MT 59255	(406)-768-2382

Tribal Lands	Mississippi in Iowa	Gailey Wanatee	Chief	director.hr@meskwaki-nsn.gov	349 Meskwaki Road	Tama, IA 52339	(515) 484-4678
	Sac and Fox Tribe of the						
Tribal Lands	Sac and Fox Nation of Missouri in Kansas and Nebraska	Twen Barton	Chairperson	tbarton@sacandfoxcasino.com	305 N. Main Street	Reserve, KS 66434	(785) 742-7471
Tribal Lands	Sac and Fox Nation	George Thurman	Principal Chief	chief@sacandfoxnation-nsn.gov	Rt. 2, Box 246	Stroud, OK 74079	(918) 968-3526
Tribal Lands	Ponca Tribe of Nebraska	Rebecca White	Chairwoman	janc@poncatribe-ne.org	P.O. Box 288	Niobrara, NE 68760	(402) 857-3391
Tribal Lands	Ponca Tribe of Nebraska	Gary Robinette	THPO	garyr@poncatribe-ne.org	P.O. Box 288	Niobrara, NE 68760	(402) 857-3519
Tribal Lands	Otoe-Missouria Tribe of Indians	John R. Shotton	Chairman	jshotton@omtribe.org	8151 Highway 177	Red Rock, OK 754651-0348	(580) 723-4466
Tribal Lands	Omaha Tribe of Nebraska	Calvin R. Harlan	THPO	CJHarlan59@yahoo.com	P.O. Box 368	Macy, NE 68039	(402) 837-5391
Tribal Lands	Omaha Tribe of Nebraska	Amen C. Sheridan	Chairperson	asheridan@omahatribe.com	P.O. Box 368	Macy, NE 68039	(402) 837-5391
Tribal Lands	Iowa Tribe of Oklahoma	Janice Rowe-Kurak	Chairperson	rowe-kurak@iowanation.org	Rt. 1, Box 721	Perkins, OK 74059	(405) 547-2402
Tribal Lands	Iowa Tribe of Kansas and Nebraska	Timothy Rhodd	Chairman	trhodd@iowas.org	3345 Thrasher Rd.	White Cloud, KS 66094	(785) 595-3258
Tribal Lands	Iowa Tribe of Kansas and Nebraska	Alan Kelley	THPO	akelley@iowas.org	3345 Thrasher Rd.	White Cloud, KS 66094	(785) 595-3258

Interested P	arties						
Agency Type	Organization	Full Name	Title	Email	Street Address	City, State ZIP	Phone
	Bellevue Public Works				210 West Mission	Bellevue, NE	
City	Department	Jeff Roberts	Public Works Director	jeff.roberts@bellevue.net	Ave	68005	402-293-3025
	Blair Public Works					Blair, NE	
City	Department	Allen Schoemaker	Director of Public Works	allens@ci.blair.ne.us	218 S 16th Street	68008	402-426-4191
					210 W. Mission	Bellevue, NE	
City	City of Bellevue, Nebraska	Rita Sanders	Mayor	Rita.Sanders@bellevue.net	Ave.	68005	(402) 293-3020
	City of Blair, Asst City					Blair, NE	
City	Admin	Phil Green	Director of Public Works	PCGreen@ci.blair.ne.us	218 S 16th Street	68008	402-426-4195
						Council Bluffs,	
City	City of Council Bluffs	Greg Reeder	Public Works Director	greeder@councilbluffs-ia.gov	209 Pearl St.	IA 51503	712-328-4635
					209 Pearl St., Attn:	Council Bluffs,	
City	City of Council Bluffs	Matt Walsh	Mayor	wschultz@councilbluffs-ia.gov	Matt Walsh	IA 51503	(712) 328-4601
	Council Bluffs Public Works					Council Bluffs,	
City	Department- Engineering	Matt Cox	City Engineer	mcox@councilbluffs-ia.gov	209 Pearl Street	IA 51503	712-328-4635
					8116 Park View	La Vista, NE	
City	City of La Vista	Doug Kindig	Mayor	dkindig@cityoflavista.org	Blvd.	68128	
						Omaha, NE	
City	City of La Vista	John Kottman	City Engineer	jkottmann@cityoflavista.org	1819 Farnam St.	68183	(402) 331 8927
						Omaha, NE	(402) 444 -5150
City	City of Omaha	Carlos Morales	Bike and Pedestrian Coordinator	Carlos.Morales@ci.omaha.ne.us	1819 Farnam St.	68183	ext 2067
						Omaha, NE	
City	City of Omaha	Derek Miller	Transportation Planner	Derek.Miller@ci.omaha.ne.us	1819 Farnam St.	68183	402-444-5150

			1		1819 Farnam St.,	Omaha, NE	
City	City of Omaha	Jean Stothert	Mayor	Jean.Stothert@ci.omaha.ne.us	Suite 300	68183	(402) 444-5000
City	city or omana	Jean Stotnert	Mayor	Jeanistothert@enomana.ne.us	1819 Farnam St.,	Omaha, NE	(102) 111 3000
City	City of Omaha	Mikki Frost	Director, Human Resources	Mikki.frost@ci.omaha.ne.us	Room 506	68183	
City	city of Official	WIIKKI I TOSE	Director, Haman Resources	Wilkkiin Oste Ci.Omana.nc.us	100111 500	Omaha, NE	
City	City of Omaha	Ryan McClure	City Planner	Ryan.McClure@ci.omaha.ne.us	1819 Farnam St.	68183	402-444-4303
City	La Vista Public Works	Nyan Meelare	City Hamier	Tryanii vicei are e enemana. ne. as	1013 ( dillidill 36.	La Vista, NE	102 111 1303
City	Department	Joe Soucie	Public Works Director	jsoucie@cityoflavista.org	9900 Portal Road	68128	402-331-8927
City	Mayor's Youth Leadership	Joe Soucie	T done Works Director	Journe General and States	1819 Farnam St.,	Omaha, NE	102 331 0327
City	Commission	Daniel Ritter	Student	2014242@prep.creighton.edu	Suite 300	68183	
City	Commission	Damer Ricce	Student	2011212@prep.oreigntomedu	Suite 300	Omaha, NE	
City	Metro	Curt Simon	Executive Director	csimon@ometro.com	2222 Cuming Street	68131	402-341-7560
City	Witte	care simon	Executive Bil ector	comong ometro.com	ZZZZ carriing street	Omaha, NE	102 3 12 7 3 0 0
City	Metro	Evan Schweitz	Transit Planner	eschweitz@ometro.com	2222 Cuming Street	68131	402-341-0800
City	Omaha Public Works	Evan Schweitz	City Engineer - Transportation	C3CHWCH2@OHICHO.COHI	1819 Farnam	Omaha, NE	402 341 0000
City	Department	Todd Pfitzer	Services	todd.pfitzer@ci.omaha.ne.us	Street, Suite 600	68183	402-444-5226
City	Papillion Public Works	Todu Filtzei	Services	todd.piitzer@ci.omana.ne.ds	145 West Second	Papillion, NE	402-444-3220
City	Department	Marty Leming	Public Works Director	mleming@papillion.org	St.	68046	402-597-2043
City	Southwest Iowa Transit	ivially Leming	Fublic Works Director	тпетппашрарппоп.огд	Ji.	Atlantic, IA	402-337-2043
City		Steve Andersen		steve.andersen@swipco.org	1501 SW 7th Street	50022	712-243-4196
City	Agency	Steve Andersen		steve.andersen@swipco.org	1301 307 7111 311 661		712-243-4190
Country	Cass County Department of	Longy Thorno	Donartment Head	roads@ssssss.org	13860 12th St .	Plattesmouth, NE 68048	402 206 0252
County	Roads	Lenny Thorne	Department Head	roads@cassne.org			402-296-9353
Country	Cass County Nahraska	Jim Peterson	Commissioner	distinguished and a second and	346 Main St., Rm	Plattsmouth,	(402) 206 0200
County	Cass County, Nebraska	Jim Peterson	Commissioner	dist3comm@cassne.org	202	NE 68048	(402) 296-9300
Carratur	Douglas County Engineer's	Dan Kutilalı	Managar Fasinasa	dan luntilah Odan alasan intu aa aan	15505 W Maple	Omaha, NE	402 444 6460
County	Office	Dan Kutilek	Manager Engineer	dan.kutilek@douglascounty-ne.gov	Road	68116	402-444-6460
C	Davida Carata Naharda	A4AB	6		1819 Farnam St.,	Omaha, NE	
County	Douglas County, Nebraska	Mary Ann Borgeson	Commissioner	maryann.borgeson@douglascounty-ne.gov	LC2, Civic Center	68183	
	Harrison County Engineer's	<b>-</b> 0.					740 644 0440
County	Office	Tom Stoner	Transportation Engineer	jtstoner@harrisoncountyia.org		Woodbine, IA	712-644-3140
					Courthouse, 2nd		
C	Handana Canala Iana	Date Carriet	Constant	deviled O's established	Floor, 111 N. 2nd	Logan , IA	
County	Harrison County, Iowa	Bob Smith	Supervisor	dumbob@iowatelecom.net	Ave.	51546	
	Mills County Engineer's				403 Railroad	Glenwood, IA	740 507 4070
County	Office	Kevin Mayberrt	Transportation Engineer	kmayberry@millscoia.us	Avenue	51534	712-527-4873
					403 Railroad	Glenwood, IA	(740) 507 4000
County	Mills County, Iowa	Ron Kohn	Supervisor	r.e.kohn@msn.com	Avenue	51534	(712) 527-4032
	Pottawattamie County				222.5.51.51	Council Bluffs,	740 000 5600
County	Engineer's Office	John Rasmussen	County Engineer	john.rasmussen@pottcounty.com	223 S 6th Street	IA 51501	712-328-5608
	Pottawattamie County,				227 S 6th St., Attn:	Council Bluffs,	()
County	lowa	Lynn Grobe	Supervisor	lynn.grobe@pottcounty.com	Lynn Grobe	IA 51501	(712) 741-5538
	Sarpy County Engineer's	5			15100 South 84th	Papillion, NE	400 507 6000
County	Office	Dennis Wilson	County Engineer	dwilson@sarpy.com	Street	68123	402-537-6900
County	Sarpy County Public Works	Pat Dowse		pdowse@sarpy.com			402-537-6917
<u> </u>					1210 Golden Gate		
					Drive #1250, c/o		
					Sarpy County	Papillion, NE	

					433 N Chestnut St,	Wahoo, NE	
County	Saunders County, Nebraska	Dave Lutton	Commissioner	luttonlaw@yahoo.com	Attn:Dave Lutton	68066	(402) 944-3383
	Saunders Department of					Wahoo, NE	
County	Roads	Steve Mika	Highway Superintendent	smika@co.saunders.ne.us	426 N Broadway	68066	402-443-8124
	Washington County,				P.O. Box 466, Attn:	Blair, NE	
County	Nebraska	Steve Kruger	Commissioner	stevenkruger@abbnebraska.com	Steve Kruger	68008	
	Washington Department of					Blair, NE	
County	Roads	Cheryl Parsons		washcoroad@huntel.net	P.O. Box 130	68008	402-426-6844
					4383 Nicholas St.,	Omaha, NE	
Developer	75 North Revitalization, Inc.	Othello Meadows	Executive Director	othello@seventyfivenorth.org	Suite 302	68131	
1					11205 S. 150 St,	Omaha, NE	
Developer	BHI Development Inc.	Jerry Torczon	Owner	jerry@birchwoodhomesinc.com	Suite 100	68138	(402) 592-3277
Developer	McCarthy Construction	Bob McCarthy	President	bobmccarthy@iowatelecom.net			
	Iowa Western Community	,		1,5		Council Bluffs,	
Educational	College	Dan Kinney	President	dkinney@iwcc.edu	2700 College Road	IA 51502	
	Metropolitan Community	,		7.5	9		
Educational	College	Heath Mello	Senator	hmello@leg.ne.gov			(402) 471-2710
				- 5 5	Office of Academic		, ,
	University of Nebraska at				& Student Affairs,		
Educational	Omaha	BJ Reed	Dean	breed@unomaha.edu	Eppley #202	Omaha, NE	(402) 554-2262
Educational	UNO- Dept of PBA	Angie Eikenberry	Associate Professor	aeikenberry@mail.unomaha.edu			402-554-3488
Laacational	оно версонън	7 tigle Likeliberry	Associate Froressor	demenseriy@man.anomana.eaa	McCauley Center,	,	102 33 1 3 100
					12809 W. Dodge	Omaha, NE	
Local	Alegent Creighton Health	Sarah Sjolie		Sarah.Sjolie@alegent.org	Rd.	68154	(402) 343-4507
	Glenwood Area Chamber of					Glenwood, IA	(102) 010 1001
Local	Commerce	Linda Washburn	Executive Director	linda@glenwoodia.com	5 North Vine St.	51534	(712) 527-3298
						Omaha, NE	
Local	Omaha Housing Authority	Clifford Scott	CEO	cscott@ohauthority.org	540 S. 27th St.	68105	(402) 444-6900
	USAF - Offutt Air Force			, ,			, ,
Military	Base	April Gray	Base Community Planner	april.gray.3@us.af.mil			(402) 271-3449
•	USAF - Offutt Air Force		Interim Director, 55th Civil				, ,
Military	Base	Bruce McCauley	Engineer Squadron	Bruce.McCauley@offutt.af.mil			(402) 294-5501
•	USAF - Offutt Air Force	,					, ,
Military	Base	Charles D Kuhl	Colonel	charles.kuhl@offutt.af.mil			(402) 294-5552
Neighborhood			University of Nebraska at			Omaha, NE	
Alliance	Benson-Ames Alliance	c/o Omaha by Design	Omaha campus	baalliance@omahabydesign.org	6001 Dodge St.	68182-0402	(402) 554-4010
Neighborhood	Market West				701 S 15 St, Studio	Omaha, NE	
Alliance	Neighborhood Alliance	Chad Eucker	President	ceacker@delineadesign.com	101	68102	(402) 547-7941
Neighborhood	Midtown Neighborhood					Omaha, NE	
Alliance	Alliance	Diana Failla	President	info@midtownomaha.org	P.O. Box 31191	68131	Not available
Neighborhood						Omaha, NE	
Alliance	North Downtown Alliance	Jennifer Zimmer		info@northdowntownomaha.com	1516 Cuming Street	68108	
Neighborhood	North Omaha				3223 North 45th	Omaha, NE	
Alliance	Neighborhood Alliance	Terrie Jackson Miller	Executive Director	nonaomaha@gmail.com	Street #310	68104	(402) 457-7848
Neighborhood	South Omaha					Omaha, NE	
Alliance	Neighborhood Alliance	Oscar Duran	President	od_1500@msn.com	PO Box 7707	68107	(402) 250-1648
					105 N 31st Ave.,	Omaha, NE	
NGO	Empowerment Network	Vicki Quates-Ferris	Director of Operations	vqferris@empoweromaha.com	Suite 101	68131	(402) 502-5153

	Avenue Scholars				7101 Mercy Road,	Omaha, NE	
NGO	Foundation	Dr. Kenneth Bird	President & CEO	kbird@avescholars.org	Suite 240	68106	(402) 991-5595
						Omaha, NE	
NGO	CQuence Health Group	Mike Cassling	CEO	mcassling@cquencehealth.com	13808 F St.	68137	
	Great Plains				1600 Great Plains	Blair, NE	
NGO	Communications	Todd Foje	CEO	tfoje@gpcom.com	Centre,	68008	(402) 426-6505
	Greater Omaha Chamber of					Omaha, NE	
NGO	Commerce	David Brown	CEO	dbrown@omahachamber.org	1301 Harney St.	68102	(402) 346-5000
NGO	lowa West Foundation	Pete Tulipana	Executive Director	ptulipana@iowawestfoundation.org	S Main St., #550	Council Bluffs, IA 51503	(712) 309-3001
1100	lowa West Foundation	Tete Tulipalia	Executive Director	ptulipana@iowawestroundation.org	12565 W Center	Omaha, NE	(712) 303-3001
NGO	Live Well Omaha	Sarah Sjolie	Executive Director	anne@livewellomaha.org	Road, Ste 220	68144	402-934-5886
1400	Metropolitan Omaha	Sarair Sjone	Executive Birector	unicenvewenomana.org	6001 Dodge St.,	00144	402 334 3000
NGO	Education Consortium	Dick Christie	Executive Director	rchristie@unomaha.edu	Kayser Hall 208	Omaha, NE	(402) 554-2865
	Metropolitan Utilities				1	Omaha, NE	, , , , , , , , , , , , , , , , , , , ,
NGO	District	Amy Lindsay	Board Member	amylindsay98@cox.net	1723 Harney St.	68102-1960	(402) 932-5554
						Omaha, NE	
NGO	NP Dodge Real Estate	Sandy Dodge	CEO	sdodge@npdodge.com	12050 Pacific St.	68154	
	Omaha Public Power						
NGO	District	Lisa Olson	Executive VP	lolson@oppd.com			
					1125 S. 103rd St.,	Omaha, NE	
NGO	Waitt Corporation	Dana Bradford	CEO	dbradford@waittcompany.com	Suite 425	68124	(402) 697-8003
	Boys & Girls Clubs of the		01: (1: (1: 0.00)	:11:	2610 Hamilton	Omaha, NE	(400) 040 4600
Non-Profit	Midlands	Nancy Williams	Chief Information Officer	nwilliams@bgcomaha.org	Street	68131	(402) 342-1600
Non Drofit	Dove Town	Dandy Coatt		Pandalah Caatt@hayatayın ara	14100 Crowford Ct	Boys Town, NE 68010	
Non-Profit	Boys Town	Randy Scott	+	Randolph.Scott@boystown.org	14100 Crawford St.	Omaha, NE	
Non-Profit	Emerging Terrain	Anne Trumble	Executive Director	anne@emergingterrain.org	1717 Vinton Street	68108	402-884-8754
Non-Profit	ENOA	Tammie Sehez					
14011 1 TOTAL	Holy Name Housing	Turring Series			3014 North 45th	Omaha, NE	
Non-Profit	Corporation	Marilyn Ross	Executive Director	mross@hnhn.omahacoxmail.com	Street	68104	(402) 453-6100
	Latino Center of the	, , , , , , ,				Omaha, NE	,
Non-Profit	Midlands	Carolina Quezada	Executive Director	cquezada@latinocenterofthemidlands.org	4821 S 24th St.	68107	(402) 733-2720
Non-Profit	ModeShift Omaha	Geoff Deold		geoff@d-aarch.com			
	NeighborWorks®Home					Omaha, NE	(402) 451-2939 x
Non-Profit	Solutions	Ken Lyons	Chief Executive Officer	klyons@nwhomesolutions.org	3520 Lake St.	68111	1100
					6001 Dodge St., c/o		
					University of	Omaha, NE	
Non-Profit	Omaha by Design	Julie Reilly	Executive Director	jreilly@omahabydesign.org	Nebraska at Omaha	68182	(402) 554-4012
	Omaha Economic		Research and Development		2221 North 24th	Omaha, NE	
Non-Profit	Development Corp.	Annette Artherton	Director	AArtherton@omahaeconomic.com	Street	68110	(402) 346-2300
Ctata	Eastern Nebraska Office on	Cueia Daviana		and demand on the sector	4222 Cantau China	Omaha, NE	402 444 6526
State	Aging	Susie Davern		susie.davern@nebraska.gov	4223 Center Street	68105	402-444-6536

# **Appendix E: ADA Compliance Facility Checklist**

1	Event:			_	
Location/Add	dress:			_	
Date and	Time:			_	
Person Comp	_			_	
	Date:			_	
Element		Accommodation Area	Yes	No	N/A
Transportation		event itself includes transportation, are wheelchair accessible vehicles ble and advertised as available to the public?			
	Is the	meeting or event located close to accessible public transportation?			
	transp	ated close to accessible public transportation, does public portation operate before and after meeting times? Ensure portation is available until at least 8 pm.			
		re an accessible route provided from the public transportation stop to the ng or facility entrance?			
	Acces	ssible parking is available (review # of car and van accessible spaces)?			
	An ac	cessible route with signage is provided from the parking lot to the facility?			
Evacuation	Do yo locati	u know the emergency evacuation plans for the meeting/training on?			
Parking	Does	the building have accessible (handicap) parking spaces?			
	If yes,	are they at least 8' wide and have 5' aisles next to them?			
Sidewalk	Are th	ere unobstructed curb ramps leading to the sidewalk (walkway)?			
Walkway	Is the	re a walkway from the parking lot to the building, at least 36" wide?			
	Does	the walkway have a stable and firm surface?			
		accessible route is different from the primary route to and through the ng, can you post signs with the wheelchair symbol that slow the route?			
	Is the	walkway level and free of steps?			
	If no, i	is there a ramp at least 36" wide?			
	If ther	re is a ramp, does it have a gentle slope (1" rise to 12" length)?			

Element	Accommodation Area	Yes	No	N/A
Fire Alarms	Are there flash fire alarm signals in the building, in the meeting/training room?			
Signage	Is there Braille text in the signage at the facility?			
Entrance/Doors	Is the door at least 36" wide (wide enough for a wheelchair)?			
	Can the hardware be operated with one hand level, push plate, etc.) with minimum of twisting or grasping?			
	Are the handles low enough to reach (maximum 48" high)? Can the door be pushed open easily?			
	Is the threshold no more than ½" high and beveled?	Ш	Ш	
	When a vestibule, is there a minimum of 48" between the sets of doors?			
Floors	Are the floors hard and not slippery?			
	Is there a floor mat to dry feet and crutch tips to prevent slipping?			
Corridors	Is there a 36" corridor, from the entrance to where the meeting/training is held?			
	Is the path free of objects projecting 4" maximum into the corridor?			
Elevators	Is there an elevator in the facility where the meeting/training is located?			$\Box$
	If yes, is it a working one that is large enough for a wheelchair?	$\overline{\Box}$	$\Box$	$\overline{\Box}$
	Are the controls within reach (maximum 48")?	$\Box$	$\Box$	$\Box$
	Do the controls have Braille?			
	Is there an audible signal ringing at each floor?			
	Is there an audible two-way emergency communication system in the elevator?			
Meeting Room	Is there enough clearance around the table for a wheelchair to move?			
	Can the wheelchair pull under the edge of the table to sit close?			
Restrooms	Is there a wide, accessible path to the restroom?	П	П	П
	Is there a toilet stall wide enough that a wheelchair can enter and close the door behind? Interior space to turn around?			
	Is the water closet (toilet) 17-19 inches high to the rim?			
	Can the wheelchair roll under the sink (29" to the bottom)?			
	Can the faucets be reached and turned on easily?			
	Are the dispensers (soap, towel, etc.) reachable (maximum 48" high)?			
	Is there a mirror at an accessible height (bottom of the mirror 44"above the floor)?			

### APPENDIX F

# Legal Public Participation Requirements

#### FEDERAL PLANNING REQUIREMENTS

As the Metropolitan Planning Organization designated for the Omaha-Council Bluffs Metropolitan Planning Area (MPA)<sup>1</sup>, MAPA is responsible under federal transportation planning law, to develop a metropolitan transportation plan (MTP)<sup>2</sup>, a transportation improvement program (TIP), and a Public Participation Plan (PPP).

The federal requirement for MPOs to develop a Public Participation Plan (PPP) was first outlined in the "Safe, Accountable, Flexible, Efficient Transportation Equity Act: A Legacy for Users" (SAFETEA-LU). Specifically, SAFETEA-LU required that the PPP be developed in collaboration with interested parties, and provide reasonable opportunities for all parties to participate and comment on regional transportation plans. The 2012 transportation reauthorization bill "Moving Ahead for Progress in the 21st Century" (MAP-21) continued to emphasize providing early and continuous opportunities for public involvement, and in 2021, the "Infrastructure Investment and Jobs Act" (IIJA) expanded upon the importance of public involvement by providing the first provisions promoting digital equity, with numerous new discretionary grant programs requiring public involvement efforts with particular attention to environmental justice considerations.

In carrying out its planning work, MAPA must comply with;

- Federal metropolitan planning law and regulations (<u>23 U.S.C. § 134</u> et seq. and <u>23 CFR Part 450</u> et seq.),
- The <u>State of Nebraska Open Meetings Act</u>,
- Iowa State law regarding Official Meetings Open to Public (Open Meetings) (<u>Iowa Code Chapter 21</u>), and
- Iowa Examination of Public Records (Open Records) (<u>Iowa Code Chapter 22</u>).

MAPA is further committed to developing and updating its regional transportation plans in accordance with the following requirements, including but not limited to:

- American with Disabilities Act of 1990 (ADA);
- Age Discrimination Act of 1975:
- Clean Air Act of 1970 (CAA);
- <u>Executive Order 12898</u> Federal Actions to Address Environmental Justice (EJ) in Minority and Low-Income Populations;
- <u>Executive Order 13166</u> Improving Access to Services for Persons with Limited English Proficiency;
- <u>Executive Order 13985</u> Advancing Racial Equity and Support for Underserved Communities Through the Federal Government;

<sup>&</sup>lt;sup>1</sup> Referred to as the Transportation Management Area (TMA)

<sup>&</sup>lt;sup>2</sup> Referred to as the Long Range Transportation Plan (LRTP)

- Executive order 14008, Tackling the Climate Crisis at Home and Abroad
- Title VI of the Civil Rights Act.

MAPA's Public Participation Plan procedures will follow and must comply with the following federal planning regulations set forth under 23 C.F.R. § 450.316 (a), outlined below:

- a) The MPO shall develop and use a documented participation plan that defines a process for providing individuals, affected public agencies, representatives of public transportation employees, public ports, freight shippers, providers of freight transportation services, private providers of transportation (including intercity bus operators, employer-based commuting programs, such as carpool program, vanpool program, transit benefit program, parking cash-out program, shuttle program, or telework program), representatives of users of public transportation, representatives of users of pedestrian walkways and bicycle transportation facilities, representatives of the disabled, and other interested parties with reasonable opportunities to be involved in the metropolitan transportation planning process. The participation plan shall be developed by the MPO in consultation with all interested parties and shall, at a minimum, describe explicit procedures, strategies, and desired outcomes for:
  - The MPO shall develop the participation plan in consultation with all interested parties and shall, at a minimum, describe explicit procedures, strategies, and desired outcomes for:
    - Providing adequate public notice of public participation activities and time for public review and comment at key decision points, including a reasonable opportunity to comment on the proposed metropolitan transportation plan and the TIP;
    - ii) Providing timely notice and reasonable access to information about transportation issues and processes;
    - iii) Employing visualization techniques to describe metropolitan transportation plans and TIPs;
    - Making public information (technical information and meeting notices) available in electronically accessible formats and means, such as the World Wide Web;
    - v) Holding any public meetings at convenient and accessible locations and times;
    - vi) Demonstrating explicit consideration and response to public input received during the development of the metropolitan transportation plan and the TIP;
    - vii) Seeking out and considering the needs of those traditionally underserved by existing transportation systems, such as low-income and minority households, who may face challenges accessing employment and other services;
    - viii) Providing an additional opportunity for public comment, if the final metropolitan transportation plan or TIP differs significantly from the version that was made available for public comment by the MPO and raises new material issues that interested parties could not reasonably have foreseen from the public involvement efforts;
    - ix) Coordinating with the statewide transportation planning public involvement and consultation processes under subpart B of this part; and
    - x) Periodically reviewing the effectiveness of the procedures and strategies contained in the participation plan to ensure a full and open participation

process.

- 2) When significant written and oral comments are received on the draft metropolitan transportation plan and TIP (including the financial plans) as a result of the participation process in this section or the interagency consultation process required under the EPA transportation conformity regulations (40 CFR part 93, subpart A), a summary, analysis, and report on the disposition of comments shall be made as part of the final metropolitan transportation plan and TIP.
- 3) A minimum public comment period of 45 calendar days shall be provided before the initial or revised participation plan is adopted by the MPO. Copies of the approved participation plan shall be provided to the FHWA and the FTA for informational purposes and shall be posted on the World Wide Web, to the maximum extent practicable.

#### **CONSULTATION REQUIREMENTS & ACTIVITIES**

MAPA must consult, as appropriate, with State and local agencies responsible for land use management, natural resources, environmental protection, conservation, and historic preservation concerning the development of the LRTP. There are no federally recognized Indian Tribal lands within the MAPA region. MAPA's consultation requirements under federal planning regulations are set forth under 23 C.F.R. § 450.316(b)-(e) as follows:

- b) In developing metropolitan transportation plans and TIPs, the MPO should consult with agencies and officials responsible for other planning activities within the MPA that are affected by transportation (including State and local planned growth, economic development, tourism, natural disaster risk reduction, environmental protection, airport operations, or freight movements) or coordinate its planning process (to the maximum extent practicable) with such planning activities. In addition, the MPO shall develop the metropolitan transportation plans and TIPs with due consideration of other related planning activities within the metropolitan area, and the process shall provide for the design and delivery of transportation services within the area that are provided by:
  - 1) Recipients of assistance under title 49 U.S.C. Chapter 53;
  - Governmental agencies and non-profit organizations (including representatives
    of the agencies and organizations) that receive Federal assistance from a source
    other than the U.S. Department of Transportation to provide non-emergency
    transportation services; and
  - 3) Recipients of assistance under 23 U.S.C. 201-204.
- c) When the MPA includes Indian Tribal lands, the MPO shall appropriately involve the Indian Tribal government(s) in the development of the metropolitan transportation plan and the TIP.
- d) When the MPA includes Federal public lands, the MPO shall appropriately involve the Federal land management agencies in the development of the metropolitan transportation plan and the TIP.
- e) MPOs shall, to the extent practicable, develop a documented process(es) that outlines roles, responsibilities, and key decision points for consulting with other governments and agencies, as defined in paragraphs (b), (c), and (d) of this section, which may be included in the agreement(s) developed under § 450.314.

#### TITLE VI, AND ENVIRONMENTAL JUSTICE

Consideration of Environmental Justice (EJ) in the transportation planning process stems from Title VI of the Civil Rights Act of 1964 (Title VI). Title VI establishes the need for transportation agencies to disclose to the public the benefits and burdens of proposed projects on minority populations. Title VI states that;

"No person in the United States shall, on the ground of race, or national origin, be excluded from participation in, be denied the benefits of, or be subjected to discrimination under any program or activity receiving Federal financial assistance."

Title VI not only bars intentional discrimination, but also unjustified disparate impact discrimination, or, discrimination resulting from policies and practices that are neutral on their face (i.e., there is no evidence of intentional discrimination), but have the effect of discrimination on protected groups. Considerations were expanded to include age with the "Age Discrimination Act of 1975", which prohibits discrimination on the basis of age in programs or activities receiving federal-aid funds, and low income populations with Executive Order 12898 "Federal Actions to Address Environmental Justice in Minority Populations and Low-Income Populations" (1994).

EO 12898 expanded upon Title VI, requiring each covered federal agency to "make achieving environmental justice part of its mission by identifying and addressing, as appropriate, disproportionately high and adverse human health or environmental effects of its programs, policies, and activities on minority populations and low-income populations", and establishing an Interagency Working Group on Environmental Justice to assist agencies in its implementation. In 2011, seventeen federal agencies, including the U.S. Department of Transportation (DOT) signed the "Memorandum of Understanding on Environmental Justice and Executive Order 12898" (EJ MOU), which advanced agency responsibilities and reporting requirements and reaffirming that agencies ensure meaningful opportunities exist for the public to submit comments and recommendations relating to the agency's planning efforts, programs, policies, and activities. EO 12989 and the 2011 EJ MOU reinforce and expand upon Title VI, ensuring that every federally funded project nationwide considers the human environment when undertaking the planning and decision-making process.

In 2012, in accordance with the EJ MOU, the Department of Transportation (DOT) revised their EJ Strategy (originally drafted in 1995). The updated strategy requires the goals of EJ be adhered to throughout all agency activities, including transportation planning and project development, and to promote those goals through public outreach efforts conducted by the Department and its funding recipients. The DOT's guiding EJ principles are briefly summarized as follows, and must be adhered to by all federally funded agencies including MPOs;

- 1. To ensure the full and fair participation by all potentially affected communities in the transportation decision-making process,
- 2. To avoid, minimize, or mitigate disproportionately high and adverse human health and environmental effects, including social and economic effects, on minority populations and low-income populations, and
- 3. To prevent the denial of, reduction in, or significant delay in the receipt of benefits by minority and low income populations.

The Federal Transit Authority (FTA) also issued guidance in response to the EJ MOU in the form of two circulars; FTA Circular 4702.1B, Title VI Requirements and Guidelines for Federal Transit Administration Recipients, and FTA Circular 4703.1, Environmental Justice Policy Guidance for Federal Transit Administration Recipients. The first of which specified new reporting requirements and added a requirement for mapping and charts to analyze the impacts of the distribution of State and Federal public transportation funds. The second provides recommendations to MPOs on how to engage EJ populations in the transportation decision making process, how to determine if EJ populations would be disproportionately negatively impacted by a plan, project, or activity, and how to mitigate those impacts.

Executive Order 13985 (2021), "Advancing Racial Equity and Support for Underserved Communities Through the Federal Government" requires identification of methods to assess equity, and an equity assessment in all federal agencies, developed in consultation with members of communities that have been historically underrepresented in the Federal Government and underserved by, or subject to discrimination in, Federal policies and programs. It also established an equitable data working group to disaggregate federal datasets by key demographic variables to enhance efforts to measure and advance equity.

MAPA is committed to a more equitable and just region, and in June of 2020, the Board of Directors signed the <u>MAPA Equity Resolution</u>, with commitments to:

- 1. Ensure that equity is a regional goal and that progress toward this goal is measured in MAPA's planning work
- 2. Commit to listen to those affected and marginalized to learn how MAPA can help
- 3. Include robust representation from communities of color in MAPA boards, committees and stakeholder groups
- 4. Improve the employment, training, advancement, support and success of people of color by recruiting a diverse staff that reflects the region we serve
- 5. Review policies and programs to ensure equitable funding toward disinvested communities that will close disparities in our region and put all residents on a path toward reaching their full potential
- 6. Address the needs of African-American and other historically disadvantaged populations in the transportation planning and project selection process through Environmental Justice analysis, public engagement, and other activities
- 7. Target priority community development and economic development investments in Racially or Ethnically Concentrated Areas of Poverty (RCAP/ECAP), and
- 8. Review MAPA's work and progress in addressing these issues through a conducting an organizational equity assessment to be conducted annually at the end of each fiscal year.

MAPA's Equity Resolution is well aligned with Executive Order 14008: Tackling Climate Change at Home and Abroad, which was signed by President Biden in January of 2021, and created the government-wide Justice40 Initiative, establishing the goal that at least 40% of the benefits of certain federal investments flow to disadvantaged communities. The 2021 MAPA Equity Assessment can be found on the MAPA website, and in an effort to continue efforts towards an equitable region, MAPA released it's the Regional Equity Toolbox in 2023, which serves as a collection of equity resources and a scoring matrix for the Omaha-Council Bluffs Metropolitan Area that identifies populations that could be disproportionately impacted by gaps in transportation.

MAPA's Title VI Plan was updated in January of 2021. It includes a Demographic Profile for the region, as well as the environmental justice analysis and ADA self assessment. MAPA's Title VI Plan outlines MAPA's responsibilities in Program Administration, Complaints, Data Collection, Environmental Review Requirements, Training Programs, Title VI Plan Updates, Annual Accomplishment Reports, Public Dissemination, Elimination of Discrimination, Maintaining Legislative and Procedural Information, and information on how MAPA is implementing, initiating, and monitoring the agency's Title VI program and Title VI and ADA activities. MAPA's Title VI Plan also contains information on Limited English Proficiency (LEP) households in the region, and a four factor analysis, conducted in accordance with EO 13166, to determine the level and extent of language assistance measures. MAPA's Title VI Plan also contains provisions for providing appropriate aids and services leading to effective communication for qualified persons with disabilities so they can participate equally in MAPA's programs, services, and activities, in accordance with the American with Disabilities Act of 1990.